







Mayor

Ken Broadway

Vice-Mayor

Greg Janda

Councilmembers

David Bass Jill Gayaldo Bill Halldin

City Manager

Aly Zimmermann

Assistant City Manager

Sherri Conway



TABLE OF CONTENTS

Vision Statement	1
Executive Summary	3
Capital Improvement Plan Accomplishments	5
Capital Improvement Plan Overview	6
Capital Improvement Plan Timeline	8
How the Capital Improvement Plan is Organized	9
How to Read the Project Detail Sheets	10
Capital Improvement Plan Summary by Fund	12
Facility Improvement Projects	17
Roadway Improvement Projects	33
Stormwater Pipe Improvement Projects	71
Parks and Trails Improvement Projects	77
Future Improvement Projects	89
Equipment	119
Appendices	123
Acronyms	125
Glossary	127
Guide to Funds	131
Description of Funds	133
Traffic Impact Fee and Capital Improvement Program	139
Index	147





Vision Statement

To become a City that provides its citizens with exceptional quality of life, while maintaining its small-town sense of community.



EXECUTIVE SUMMARY

The City of Rocklin Capital Improvement Plan (CIP) is a five-year planning document to identify the current and future capital improvement needs of the City and to align those needs with the appropriate timing and financing in a way that assures the most responsible and efficient use of City resources.

This document is prepared separately from the City's Operating Budget in order to provide a more thorough and detailed description of the City's capital improvement projects and equipment contained within.

Each year, all projects and equipment included in the plan are reviewed, and requests for new projects and equipment are considered. Pursuant to the City's Strategic Plan and long-range planning objectives, each request is analyzed according to need, relative priority, and the City's ability to implement it using available resources. Existing capital projects are reassessed annually to determine if adjustments are needed due to changes in conditions or needs.

The five (5) year CIP is based on the City Council and City administration's recognition of the need to have a comprehensive and financially balanced plan to maintain and improve its capital infrastructure and facilities to meet the needs of a dynamic city.

CIP Committee Recommendations:

Sixteen (16) Previously Approved Projects:

ADA Transition Program - Housing and Urban Development (HUD) Specific Areas

ADA Transition Program - Non-Housing and Urban Development (HUD) Areas

Aguilar Road Improvements

Annual Road Maintenance Program

City Hall Office Space Study and Remodel

Granite Drive Median

Mission Hills Reconstruction Phase IV

Monument Springs Bridge

Park Play Structure Replacements

Pavement Rehabilitation

Police Department HVAC and Roof Replacement

Reserve Apparatus Storage

Rocklin Road / Sierra College Corridor Multimodal Enhancements

Sierra College Blvd. Widening (Schriber to Dominguez)

Stormwater Pipe Replacement Program

Sunset Whitney Recreation Area Improvements

EXECUTIVE SUMMARY

Six (6) New Projects:

Blue Oaks Pedestrian Crossing
Citywide Roadway Resurfacing
Five Star Blvd. and Destiny Drive Reconstruction
I-80 Westbound Auxiliary Lane
Placer County Water Agency Roadway Improvements
Sierra College Blvd. Roadway Rehabilitation

Fourteen (14) Unfunded Future Projects:

City Hall HVAC Refurbishment
Community Center Renovation
Farron Street Railroad Crossing Pedestrian Improvement
Johnson Springview Community Park Parking Lot
Kathy Lund Community Park Parking Lot
Kathy Lund Community Park Picnic Pavilion
Pacific Street - Curb, Gutter, and Sidewalk
Park Drive Resurface and Restripe
Public Safety Training Center
Quarry District Alley Work
Railroad Avenue North West Extension
Sunset Blvd. Sidewalk
Sunset Park Trail Phase A
Whitney Ranch Pkwy and University Avenue Roundabout

One (1) Equipment:

Fire Station Alerting

When projects are in-progress, but not fully completed by the end of the budgeted fiscal year, the project's remaining expenditure budget may carry-forward into the following fiscal year to allow for project completion.

Five (5) In-Progress Projects Completing in FY 2023/24:

Fire Station 24 Security
Fire Station 25 Privacy
Fire Station 25 Security
Bike Pump Track
Sunset Whitney Recreation Area Restrooms

CAPITAL IMPROVEMENT PLAN ACCOMPLISHMENTS

The Capital Improvement Plan has proven to be successful in achieving numerous capital improvement project accomplishments.

Some of the significant accomplishments in FY 2022/23 include:

• Argonaut Culvert Replacement

Replaced the failed pipe, restored the headwall and endwall, and repaired the pedestrian pathway pavement allowing Clover Valley Creek to flow under Argonaut Avenue.

• Pacific Street Roundabout

Replaced existing signalized intersection with a multilane roundabout with new pavement and street lighting system.

• Sunset Whitney Recreation Area East Trails

Replaced existing pathway on eastern portion of the Sunset Whitney Recreation Area.

CAPITAL IMPROVEMENT PLAN OVERVIEW

Throughout the course of a year various City departments identify and compile lists of capital improvement projects and equipment requests that are then submitted during the budget process. In order to systematically review and evaluate these requests, a Capital Improvement Plan (CIP) has been developed. The Capital Improvement Plan (CIP) is a planning document to ensure that the City's infrastructure and equipment are appropriate and adequate to serve the needs of the citizens of Rocklin.

Capital Assets

Capital assets are real or personal property that have a value equal to or greater than the capitalization threshold and have an estimated useful life of greater than one year. The threshold for infrastructure is set at \$100,000. The thresholds for all assets other than infrastructure are \$10,000 unless the asset is acquired using grant funds, in which case it is \$5,000.

CIP Committee

The CIP Committee is comprised of staff representing various departments:

Aly Zimmermann, City Manager
Tameka Usher, Director of Administrative Services
Daniel Choe, Deputy Director of Administrative Services
Justin Nartker, Director of Public Services
David Mohlenbrok, Director of Community Development
Kevin Huntzinger, Director of Parks and Recreation
Reginald Williams, Fire Chief
Rustin Banks, Police Chief
Matt McClure, Public Services Manager
Karen Egyud, Public Services Administrative Analyst
Debbie Draper, Public Services Business Technician

Project Prioritization

The prioritization of proposed CIP projects is critical in determining which projects will be included in the five-year program planning period. Factors such as Federal, State, and safety regulations, demands due to increased population, potential for increased efficiencies, maintenance of existing service levels and funding availability are all analyzed. Additionally, projects defined as part of the City's Strategic Plan are given high priority.

CAPITAL IMPROVEMENT PLAN OVERVIEW

CIP Management

The CIP Committee and City staff manages the CIP on an ongoing basis throughout the fiscal year, providing progress reports when needed, evaluating new opportunities, and resolving issues.

The following are some activities related to the management of the CIP:

- New CIP projects, with funding identified in the current fiscal year, must be approved before work can begin. The availability of funding and staffing are confirmed, as well as determining that the need for the project still exists.
- Oversight to ensure the funds are used for improvement projects and equipment according to City policies and procedures.
- The projected expenditures shown for future fiscal years are provided primarily for project planning and financial budgeting purposes and do not reflect a commitment of funds past the first fiscal year of the plan.
- After a CIP project and the associated budget is adopted, there may be a need to
 either increase a project budget or add a new project to the CIP prior to the next
 CIP budget cycle. In these cases, a request will be submitted to the City Council
 for approval.

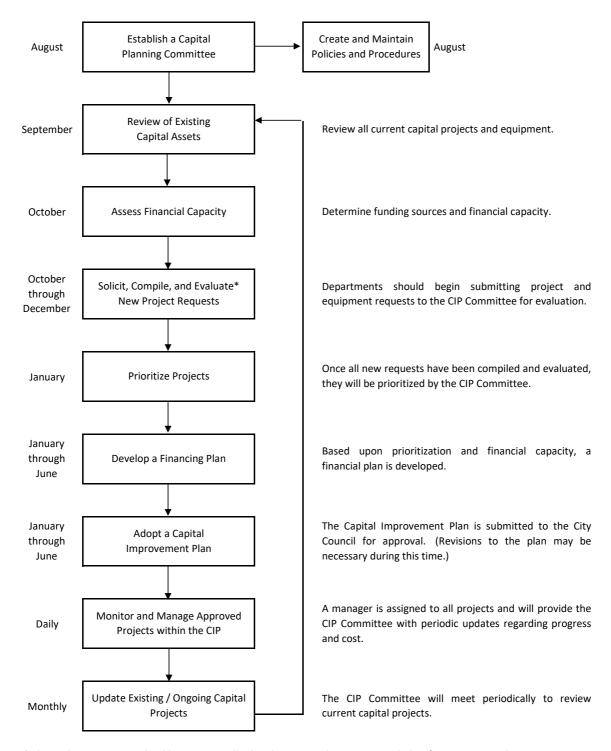
Traffic Impact Fees and Capital Improvement Program

Consistent with the Rocklin General Plan, new development in the City will occur, generating additional traffic throughout the City and contributing to the degradation of traffic levels of service. Street improvements necessary to maintain acceptable levels of service are identified in the Circulation Element of the General Plan, along with various methods of financing these improvements. One of these methods is the Traffic Impact Fee. The purpose of the Traffic Impact Fee is to finance street improvements to reduce the impacts caused by new development within the City.

A study was conducted dated May 23, 2007 (Resolution 2007-126) and amended to update the Traffic Impact Fee on July 26, 2011 (Resolution 2011-125). The purpose of the study was to determine roadway improvement needs, improvement costs, and a fee determination. Impact fees collected shall only be used to finance the street improvements described or identified within the "City of Rocklin Traffic Impact Fees and Capital Improvement Program" (the "Fee Report").

The City is currently working with Fehr and Peers to update the existing "Fee Report". However, it will be at least a year before the update will be completed.

CAPITAL IMPROVEMENT PLAN TIMELINE



^{*} The evaluation process should encompass all related project and asset costs including future associated operating, overhead, and maintenance costs.

HOW THE CAPITAL IMPROVEMENT PLAN IS ORGANIZED

The Capital Improvement Plan projects and equipment are categorized in the following manner:

- Facility Improvements
- Roadway Improvements
- Stormwater Pipe Improvements
- Parks and Trails Improvements
- Future Improvements
- Equipment

Each of these categories is separately identified in the CIP and includes expenditures or estimated cost by project or equipment type.

Facility Improvements

Facility Improvements vary in scale and type and are necessary to maintain operations, expand capacity or efficiencies, or to increase the life of the facility. These projects can also provide opportunities to improve access so that programs and services are more easily available.

Roadway Improvements

Roadway Improvements include construction of new streets, reconstruction of existing streets and provisions for the widening or improvement of existing thoroughfares including the acquisition of ROW, traffic signals, and other related traffic capacity and safety needs.

Stormwater Pipe Improvements

Improvements or capital repairs to the City's stormwater pipe system.

Parks and Trails Improvements

Improvements relative to parks and trails include the implementation of various park plans and trails, and the upgrading and construction of additional improvements.

Future Improvements

The Future Improvements section includes any improvements that are currently not funded, and some of which may be contingent on the growth of the City and the demands on the current infrastructure.

Equipment

Equipment used for City operations that are not permanently attached to real property.

HOW TO READ THE PROJECT DETAIL SHEETS

Each Project Detail Sheet outlines enough basic project information to help a reader understand the scope and cost of the project. Following is an explanation of what the CIP project detail sheets contain and how to read them.

The **Project Name** is the name that has been assigned to the project.

A **Project** # is assigned upon approval of a project and is provided where applicable.

If a project is **New**, or has been designated as **Ongoing**, it will be labeled at the top of the page.

The **Project Category** designates which of the following categories the project falls under, and is also noted at the top of the page.

The **Location** describes the approximate site(s) within the City where the project will take place.

The responsible **Project Manager** is provided by each department.

The estimated **Start** and **Completion Dates** are provided by each department.

The requesting department provides a brief project **Description / Justification** which describes the basic scope and need for the project.

The **Schedule by Cost Element** represents both actual expenditures incurred to date and projected expenditures by the categories as defined below. Please note that projects are not required to include expenditures in all categories.

- Land / ROW Includes property acquisition, right-of-way and related acquisition services.
- **Planning / Design** Includes concept and schematic design, feasibility analysis, scheduling, and specification preparation.
- **Construction** Includes bid administration and the award of contract and construction.
- Misc. Additional expenses such as environmental studies, etc.
- Contingency 15% A project contingency is provided for most projects due to the uncertain nature of construction costs.

The **Schedule by Funding Source** identifies the source(s) which have been identified to fund the project. Final funding sources will be determined by 1) the amount of funds available and 2) by the project's priority.



Capital Improvement Plan - Summary

Capital Improvement Plan - Projects	Project	Actual Thru FY 2021/22		2022/23 of 2/2023	F	Y 2023/24	F	Y 2024/25	F	Y 2025/26	F	Y 2026/27	F	/ 2027/28		Total
General Fund (100)																·
Breen Park Play Structure Replacement	10605	-		-		-		-		-		212,800		-		212,800
City Hall Office Space Study and Remodel	45421	-		290,000		210,000		-		-		-		-		500,000
Fire Station 24 Security	45451	-		103,500		-		-		-		-		-		103,500
Fire Station 25 Privacy	41016	-		322,500		-		-		-		-		-		322,500
Fire Station 25 Security	41017	-		100,600		-		-		-		-		-		100,600
Granite Drive Median	50012	-		-		-		145,000		-		-		-		145,000
Mansion Oaks Park Play Structure Replacement	10605	-		-		-		-		-		-		207,000		207,000
Memorial Park Play Structure Replacement	10605	-		-		-		92,000		-		-		-		92,000
Sunset Whitney Recreation Area Improvements	Multi	-		764,800		1,000,000		-		-		-		-		1,764,800
Sunset Whitney Recreation Area Restrooms	21010	-		230,000		-		-		-		-		-		230,000
Wesley Park Play Structure Replacement	10605	-		-		-		-		212,800		-		-		212,800
Subtotal General Fund		\$ -	\$	1,811,400	\$	1,210,000	\$	237,000	\$	212,800	\$	212,800	\$	207,000	\$	3,891,000
Gas Tax (201)				, , , , ,					Ė		÷	,			Ė	
Annual Road Maintenance Program	50007	Ongoing		405,000				405,000		405,000		405,000		405,000		2,025,000
g	30007		_		_	-	_	•	_		_	-	_		_	
Subtotal Gas Tax		\$ -	\$	405,000	Ş	-	\$	405,000	Ş	405,000	Ş	405,000	Ş	405,000	Ş	2,025,000
SB1 - Road Maintenance & Rehabilitation (205)																
Annual Road Maintenance Program	50007	Ongoing		-		-		500,000		500,000		500,000		500,000		2,000,000
Mission Hills Reconstruction - Phase IV	50154	-		-		702,800		-		-		-		-		702,800
Subtotal SB1 - Road Maintenance & Rehabilitation	ı	\$ -	\$	-	\$	702,800	\$	500,000	\$	500,000	\$	500,000	\$	500,000	\$	2,702,800
SB 325 - Sales Tax (210)																
ADA Transition Program - Non HUD Areas	45295	Ongoing		208,800		249,500		300,000		300,000		300,000		300,000		1,658,300
Aguilar Road Improvements	50104	155,000		500,000		300,000		1,165,000		-		-		-		2,120,000
Annual Road Maintenance Program	50007	Ongoing		456,700		805,000		400,000		400,000		400,000		400,000		2,861,700
Blue Oaks Pedestrian Crossing	50177	27,800		-		333,000		-		-		-		-		360,800
Five Star Blvd. and Destiny Drive Reconstruction	50049	-		-		1,315,000		-		-		-		-		1,315,000
Granite Drive Median	50012	-		-		-		-		856,300		-		-		856,300
Pavement Rehabilitation	50005	-		-		150,000		_		-		_		-		150,000
Placer County Water Agency Roadway Improv.	50174	-		-		300,000		_		-		_		-		300,000
Sierra College Blvd. Roadway Rehabilitation	50091	_		-		1,768,600		2,288,600		2,252,600		_		_		6,309,800
Stormwater Pipe Replacement Program	50139	Ongoing		460,000		632,500		632,500		632,500		632,500		632,500		3,622,500
Subtotal SB 325 - Sales Tax		\$ 182,800	\$	1,625,500	\$	5,853,600	\$	4,786,100	\$	4,441,400	\$	1,332,500	\$	1,332,500	\$	19,554,400
		3 102,000	٠	1,623,300	Ą	3,633,600	ş	4,760,100	ņ	4,441,400	ŗ	1,332,300	٠	1,552,500	۶	19,554,400
Bicycle and Pedestrian (212)	=====															400.000
Aguilar Road Improvements	50104	-		-		100,000		-		-		-		-	Ļ	100,000
Subtotal Bicycle and Pedestrian		\$ -	\$	-	\$	100,000	\$	-	\$	-	\$	-	\$	-	\$	100,000
Community Facilities District #5 (232)																
Night Ridge Park Play Structure Replacement	10605	-		-		-		212,800		-		-		-		212,800
Ruhkala Park Play Structure Replacement	10605	-		-		-		-		-		212,800		-		212,800
Subtotal Community Facilities District #5		\$ -	\$	-	\$	-	\$	212,800	\$	-	\$	212,800	\$	-	\$	425,600
Streets Grants (240)																
Citywide Roadway Resurfacing	50004	-		-		-		-		2,350,000		-		-		2,350,000
Granite Drive Median	50012	-		-		-		_		5,000		_		-		5,000
I-80 Westbound Auxiliary Lane	50161	_		600,000		275,000		_		_		525,000		_		1,400,000
Pavement Rehabilitation	50005	103,200		21,300		1,750,500		1,226,900		_		_				3,101,900
Rocklin Road/Sierra College Corridor Multimodal	50162	1,164,200		850,000		3,100,000		5,100,000		_		_				10,214,200
Sierra College Blvd. (Schriber to Dominguez)	50164	_,10 .,200		-		345,000		-,===,000		_				_		345,000
	20104	\$ 1 267 400	ć	1 471 200	ć		ć	6,326,900	ċ	2 255 000	ć	525,000	ć		ć	
Subtotal Streets Grants		\$ 1,267,400	\$	1,471,300	\$	5,470,500	\$	0,320,900	\$	2,355,000	Þ	525,000	Þ	-	Þ	17,416,100
CDBG - HUD Entitlement (257)				40= 5= :		400		222		222		222		200		4.400.5
ADA Transition Program - HUD Specific Areas	69628	Ongoing		185,200		195,100		200,000		200,000		200,000		200,000	_	1,180,300
Subtotal CDBG - HUD Entitlement		\$ -	\$	185,200	\$	195,100	\$	200,000	\$	200,000	\$	200,000	\$	200,000	\$	1,180,300

Capital Improvement Plan - Summary

Capital Improvement Plan - Projects	Project		al Thru)21/22		/ 2022/23 of 2/2023	F	Y 2023/24	F	Y 2024/25	FY 2025/26	F	Y 2026/27	F	Y 2027/28		Total
Traffic Circulation Impact Fees (302)																
Monument Springs Bridge	50173		-		-		1,500,000		-	-		-		-		1,500,000
Rocklin Road/Sierra College Corridor Multimodal	50162		-		-		-		8,750,000	-		-		-		8,750,000
Sierra College Blvd. (Schriber to Dominguez)	50164		24,200		30,000		-		-	-		-		-		54,200
Subtotal Traffic Circulation Impact Fees		\$	24,200	\$	30,000	\$	1,500,000	\$	8,750,000	\$ -	\$	-	\$	-	\$	10,304,200
Capital Construction Impact Fees (304)																
Police Department HVAC and Roof Replacement	45461		-		-		1,275,000		-	-		-		-		1,275,000
Reserve Apparatus Storage	45455		-		136,300		23,700		-	-		-		-		160,000
Subtotal Capital Construction Impact Fees		\$	-	\$	136,300	\$	1,298,700	\$	-	\$ -	\$	-	\$	-	\$	1,435,000
North West Rocklin Community Park Fee (307)																
Bike Pump Track	45225		-		920,000		-		-	-		-		-		920,000
Subtotal North West Rocklin Community Park Fee	•	\$	-	\$	920,000	\$	-	\$	-	\$ -	\$	-	\$	-	\$	920,000
Unfunded																
Rocklin Road/Sierra College Corridor Multimodal	50162		-		-		-		1,150,000	15,000,000		5,000,000		-		21,150,000
Subtotal Unfunded		\$	-	\$		\$	-	\$	1,150,000	\$ 15,000,000	\$	5,000,000	\$	-	\$	21,150,000
Total Dusinets		¢ 1.	174 400	,	6 594 700	,	16 220 700	_	22 567 900	ć 22 114 200	_	0 200 100	٠	2 644 500	,	91 104 400
Total Projects		\$ 1,4	174,400	\$	6,584,700	>	16,330,700	\$	22,567,800	\$ 23,114,200	\$	8,388,100	\$	2,644,500	>	81,104,400

Capital Improvement Plan - Equipment											
General Fund (100)											
Fire Station Alerting (Equipment)		-	275,000		275,000	-	-	-		-	550,000
Subtotal General Fund	\$	-	\$ 275,000	\$	275,000	\$ -	\$ -	\$ -	\$	-	\$ 550,000
Total Equipment	\$	-	\$ 275,000	\$	275,000	\$ -	\$ -	\$ -	\$	-	\$ 550,000
Total Capital Improvement Plan	<u> </u>	1,474,400	\$ 6,859,700	\$ 1	16,605,700	\$ 22,567,800	\$ 23,114,200	\$ 8,388,100	\$ 2,64	14,500	\$ 81,654,400

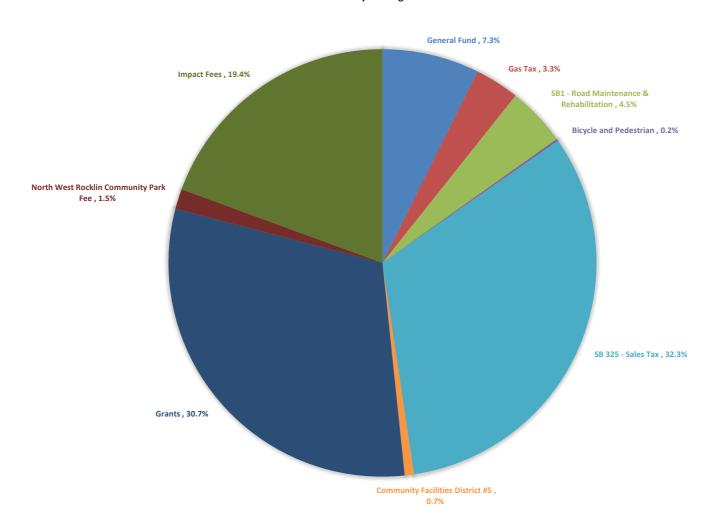
Summary by Category	Actual Thru FY 2021/22	FY 2022/23 As of 2/2023	FY 2023/24	FY 2024/25	FY 2025/26	FY 2026/27	FY 2027/28	Total
Facility Improvements	-	952,900	1,508,700	-	-	-	-	2,461,600
Roadway Improvements	1,474,400	3,257,000	13,189,500	21,630,500	22,268,900	7,330,000	1,805,000	70,955,300
Stormwater Pipe Improvements	-	460,000	632,500	632,500	632,500	632,500	632,500	3,622,500
Parks & Trails Improvements	-	1,914,800	1,000,000	304,800	212,800	425,600	207,000	4,065,000
Equipment	-	275,000	275,000	-	-	-	-	550,000
Total	\$ 1,474,400	\$ 6,859,700	\$ 16,605,700	\$ 22,567,800	\$ 23,114,200	\$ 8,388,100	\$ 2,644,500	\$ 81,654,400



Capital Improvement Plan by Fund

Capital Improvement Plan	Actual Thru FY 2021/22	FY 2022/23 As of 2/2023	FY 2023/24	FY 2024/25	FY 2025/26	FY 2026/27	FY 2027/28	Total
General Fund (100)	-	2,086,400	1,485,000	237,000	212,800	212,800	207,000	4,441,000
Gas Tax (201)	-	405,000	-	405,000	405,000	405,000	405,000	2,025,000
SB1 - Road Maintenance & Rehabilitation (205)	-	-	702,800	500,000	500,000	500,000	500,000	2,702,800
SB 325 - Sales Tax (210)	182,800	1,625,500	5,853,600	4,786,100	4,441,400	1,332,500	1,332,500	19,554,400
Bicycle and Pedestrian (212)	-	-	100,000	-	-	-	-	100,000
Community Facilities District #5 (232)	-	-	-	212,800	-	212,800	-	425,600
Streets Grants (240)	1,267,400	1,471,300	5,470,500	6,326,900	2,355,000	525,000	-	17,416,100
CDBG - HUD Entitlement (257)	-	185,200	195,100	200,000	200,000	200,000	200,000	1,180,300
Traffic Circulation Impact Fees (302)	24,200	30,000	1,500,000	8,750,000	-	-	-	10,304,200
Capital Construction Impact Fees (304)	-	136,300	1,298,700	-	-	-	-	1,435,000
North West Rocklin Community Park Fee (307)	-	920,000	-	-	-	-	-	920,000
Unfunded	-	-	-	1,150,000	15,000,000	5,000,000	-	21,150,000
Total Capital Improvement Plan	\$ 1,474,400	\$ 6,859,700	\$ 16,605,700	\$ 22,567,800	\$ 23,114,200	\$ 8,388,100	\$ 2,644,500	\$ 81,654,400

Total by Funding Source



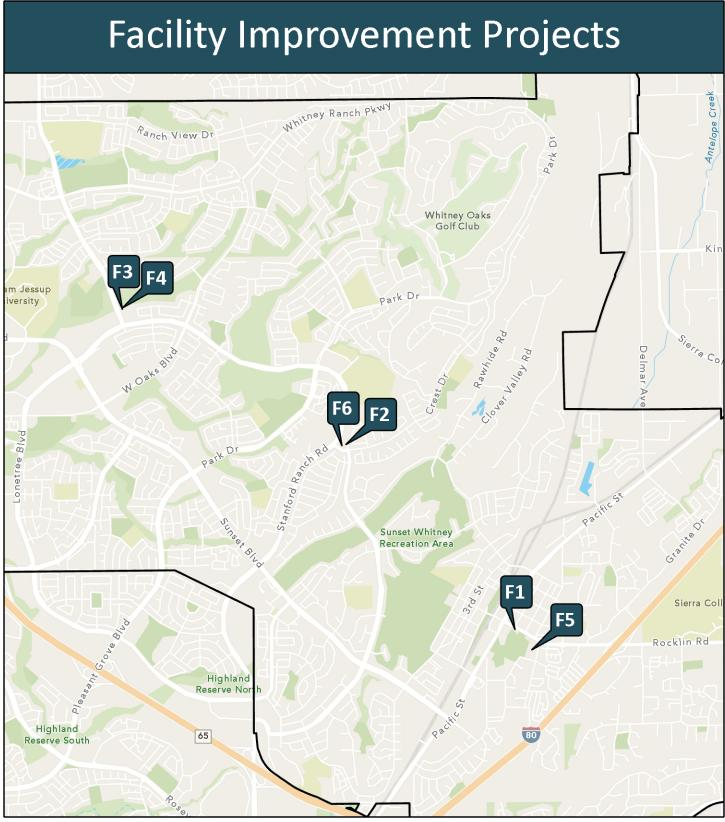
^{*}Percentages Do Not Include Unfunded Amounts



Capital Improvement Plan

Facility Improvement Projects







- F1 City Hall Office Space Study and Remodel
- F2 Fire Station 24 Security
- F3 Fire Station 25 Privacy

No. Project

- F4 Fire Station 25 Security
- F5 Police Department HVAC and Roof Replacement
- F6 Reserve Apparatus Storage

FACILITY IMPROVEMENT PROJECTS

Summary by Cost Element and Funding Source

Schedule by Cost Element	Actual Thru FY 2021/22	FY 2022/23 As of 2/2023	FY 2023/24	FY 2024/25	FY 2025/26	FY 2026/27	FY 2027/28	Total
Land / ROW	-	-	-	-	-	-	-	-
Planning / Design	-	35,000	10,000	-	-	-	-	45,000
Construction	-	798,200	1,303,200	-	-	-	-	2,101,400
Misc.	-	-	-	-	-	-	-	-
Contingency 15%	-	119,700	195,500	-	-	-	-	315,200
Total	\$ -	\$ 952,900	\$ 1,508,700	\$ -	\$ -	\$ -	\$ -	\$ 2,461,600

Schedule by Funding Source	Actual Thru FY 2021/22	FY 2022/23 As of 2/2023	FY 2023/24	FY 2024/25	FY 2025/26	FY 2026/27	FY 2027/28	Total
100 - General Fund	-	816,600	210,000	-	-	-	-	1,026,600
304 - Capital Construction	-	136,300	1,298,700	-	-	-	-	1,435,000
	-	-	-	-	-	-	-	-
	-	-	-	-	-	-	-	-
	-	-	-	-	-	-	-	-
Total	\$ -	\$ 952,900	\$ 1,508,700	\$ -	\$ -	\$ -	\$ -	\$ 2,461,600

Facility Improvement

City Hall Office Space Study and Remodel







Project Name Project #

City Hall Office Space Study and Remodel

45421

Location

City Hall - 3970 Rocklin Road

Description / Justification

Evaluate and remodel the current space and departmental needs of the City Hall. This effort will improve efficiencies, enhance security for confidential matters and materials, and realign space for specific departmental needs.

Schedule by Cost Element	Actual Thru FY 2021/22	FY 2022/23 As of 2/2023	FY 2023/24	FY 2024/25	FY 2025/26	FY 2026/27	FY 2027/28	Total
Land / ROW	-	-	-	-	-	-	-	-
Planning / Design	-	-	-	-	-	-	-	-
Construction	-	252,200	182,600	-	-	-	-	434,800
Misc.	-	-	-	-	-	-	-	-
Contingency 15%	-	37,800	27,400	-	-	-	-	65,200
Total	\$ -	\$ 290,000	\$ 210,000	\$ -	\$ -	\$ -	\$ -	\$ 500,000

Schedule by Funding Source	Actual Thru FY 2021/22	FY 2022/23 As of 2/2023	FY 2023/24	FY 2024/25	FY 2025/26	FY 2026/27	FY 2027/28	Total
100 - General Fund	-	290,000	210,000	-	-	-	-	500,000
	-	-	-	-	-	-	-	-
	-	-	-	-	-	-	-	-
	-	-	-	-	-	-	-	-
	-	-	-	-	-	-	-	-
Total	\$ -	\$ 290,000	\$ 210,000	\$ -	\$ -	\$ -	\$ -	\$ 500,000

 Est. Start Date
 07/01/22
 Actual thru FY 2021/22
 \$

 Est. Completion Date
 06/30/24
 FY 2022/23 Budget as of 2/2023
 \$ 290,000

 Project Manager
 Matt McClure
 FY 2024 - FY 2028 Projected Funding
 \$ 210,000

Public Services Department Estimated Total Project Cost \$ 500,000

Facility Improvement

Fire Station 24 Security







Project Name Project #

Fire Station 24 Security 45451

Location

Fire Station 24 (#2) - 3401 Crest Drive

Description / Justification

Fire Station 24 is located at 3401 Crest Drive near the busy intersection of Crest Drive and Whitney Drive. The Fire Station is an essential critical facility which houses a Battalion Chief, truck company, and multiple response vehicles. Due to its location in the center of the City, Fire Station 24 has been identified as the Department Operation Center (DOC) for local disasters. The facility is equipped with a backup generator and has the necessary infrastructure and equipment to host the DOC. This request is to provide fencing and drive-thru gate access while providing security for critical infrastructure and facilities. Approximately 205' of fence line and gates will be required to secure this facility.

Schedule by Cost Element	Actual Thru FY 2021/22	FY 2022/23 As of 2/2023	FY 2023/24	FY 2024/25	FY 2025/26	FY 2026/27	FY 2027/28	Total
Land / ROW	-	-	-	-	-	-	-	•
Planning / Design	-	-	-	-	-	-	-	-
Construction	-	90,000	-	-	-	-	-	90,000
Misc.	-	-	-	-	-	-	-	-
Contingency 15%	-	13,500	-	•	-	-	-	13,500
Total	\$ -	\$ 103,500	\$ -	\$ -	\$ -	\$ -	\$ -	\$ 103,500

Schedule by Funding Source	Actual Thru FY 2021/22	FY 2022/23 As of 2/2023	FY 2023/24	FY 2024/25	FY 2025/26	FY 2026/27	FY 2027/28	Total
100 - General Fund	-	103,500	-	-	-	-	-	103,500
	-	-	-	-	-	-	-	-
	-	-	-	-	-	-	-	-
	-	-	-	-	-	-	-	-
	-	-	-	-	-	-	-	-
Total	\$ -	\$ 103,500	\$ -	\$ -	\$ -	\$ -	\$ -	\$ 103,500

 Est. Start Date
 06/01/23
 Actual thru FY 2021/22
 \$

 Est. Completion Date
 07/30/23
 FY 2022/23 Budget as of 2/2023
 \$ 103,500

 Project Manager
 Matt McClure
 FY 2024 - FY 2028 Projected Funding
 \$

Public Services Department Estimated Total Project Cost \$ 103,500

Facility Improvement

Fire Station 25 Privacy





Project Name Project #

Fire Station 25 Privacy 41016

Location

Fire Station 25 (#3) - 2001 Wildcat Blvd.

Description / Justification

Fire Station 25 houses one Type I Engine and one Type III Engine. The facility has living space for four personnel including one Fire Captain, one Fire Engineer, and two Firefighters. Living quarters for the personnel were constructed as a dorm style, but have been modified with curtains to improve privacy. The Fire Department is requesting a more permanent solution to improve employee privacy by modifying the existing facility to create individual rooms. This modification shall also include the designated Fire Captain's dorm. This room has been appropriately repurposed, yet the dorm experiences extreme weather conditions during the summer months. Modifying this dorm will require replacing a door with a wall and ensuring the area is properly ventilated.

Schedule by Cost Element	Actual Thru FY 2021/22	FY 2022/23 As of 2/2023	FY 2023/24	FY 2024/25	FY 2025/26	FY 2026/27	FY 2027/28	Total
Land / ROW	-	-	-	-	-	-	-	-
Planning / Design	-	35,000	-	-	-	-	-	35,000
Construction	-	250,000	-	-	-	-	-	250,000
Misc.	-	-	-	-	-	-	-	-
Contingency 15%	-	37,500	-	-	-	•	-	37,500
Total	\$ -	\$ 322,500	\$ -	\$ -	\$ -	\$ -	\$ -	\$ 322,500

Schedule by Funding Source	Actual Thru FY 2021/22	FY 2022/23 As of 2/2023	FY 2023/24	FY 2024/25	FY 2025/26	FY 2026/27	FY 2027/28	Total
100 - General Fund	-	322,500	-	-	-	-	-	322,500
	-	-	-	-	-	-	-	-
	-	-	-	-	-	-	-	-
	-	-	-	-	-	-	-	-
	-	-	-	-	-	-	-	-
Total	\$ -	\$ 322,500	\$ -	\$ -	\$ -	\$ -	\$ -	\$ 322,500

 Est. Start Date
 07/01/22
 Actual thru FY 2021/22
 \$

 Est. Completion Date
 11/30/23
 FY 2022/23 Budget as of 2/2023
 \$ 322,500

 Project Manager
 Matt McClure
 FY 2024 - FY 2028 Projected Funding
 \$

Public Services Department Estimated Total Project Cost \$ 322,500

Facility Improvement

Fire Station 25 Security







Project Name Project #

Fire Station 25 Security 41017

Location

Fire Station 25 (#3) - 2001 Wildcat Blvd.

Description / Justification

The Fire Department is looking to improve critical facility safety and security due to the influx of new residential communities, commercial facilities, impacts from Highway 65, and the planned development of a medical campus. This improved security will ensure access to restricted areas of the facility is maintained while allowing community access to the front of the building. To achieve this, the Department requests an electronic gate be installed that restricts access to the rear of the facility.

Schedule by Cost Element	Actual Thru FY 2021/22	FY 2022/23 As of 2/2023	FY 2023/24	FY 2024/25	FY 2025/26	FY 2026/27	FY 2027/28	Total
Land / ROW	-	-	-	-	-	-	-	•
Planning / Design	-	-	-	-	-	-	-	-
Construction	-	87,500	-	-	-	-	-	87,500
Misc.	-	-	-	-	-	-	-	-
Contingency 15%	-	13,100	-	•	-	-	-	13,100
Total	\$ -	\$ 100,600	\$ -	\$ -	\$ -	\$ -	\$ -	\$ 100,600

Schedule by Funding Source	Actual Thru FY 2021/22	FY 2022/23 As of 2/2023	FY 2023/24	FY 2024/25	FY 2025/26	FY 2026/27	FY 2027/28	Total
100 - General Fund	-	100,600	-	-	-	-	-	100,600
	-	-	-	-	-	-	-	-
	-	-	-	-	-	-	-	-
	-	-	-	-	-	-	-	-
	-	-	-	-	-	-	-	-
Total	\$ -	\$ 100,600	\$ -	\$ -	\$ -	\$ -	\$ -	\$ 100,600

 Est. Start Date
 06/01/23
 Actual thru FY 2021/22
 \$

 Est. Completion Date
 07/30/23
 FY 2022/23 Budget as of 2/2023
 \$ 100,600

 Project Manager
 Matt McClure
 FY 2024 - FY 2028 Projected Funding
 \$

Public Services Department Estimated Total Project Cost \$ 100,600

Facility Improvement

Police Department HVAC and Roof Replacement





Project Name Project #

Police Department HVAC and Roof Replacement

45461

Location

Police Department - 4080 Rocklin Road

Description / Justification

The Facilities' Reserve Study shows replacement of the Police Station HVAC units in FY 2023/24. There have been some premature failures of the single-ply roofing and some major repairs have been made to prevent leaks. The roofing needs to be replaced before any catastrophic failures occur. In order for the roofing to be replaced, all HVAC units must be removed from the roof. Since the HVAC units are scheduled for replacement in FY 2023/24, it makes the most sense financially to replace the roof at the same time.

Schedule by Cost Element	Actual Thru FY 2021/22	FY 2022/23 As of 2/2023	FY 2023/24	FY 2024/25	FY 2025/26	FY 2026/27	FY 2027/28	Total
Land / ROW	-	-	-	-	-	-	-	-
Planning / Design	-	-	10,000	-	-	-	-	10,000
Construction	-	-	1,100,000	-	-	-	-	1,100,000
Misc.	-	-	-	-	-	-	-	-
Contingency 15%	-	-	165,000	-	-	-	-	165,000
Total	\$ -	\$ -	\$ 1,275,000	\$ -	\$ -	\$ -	\$ -	\$ 1,275,000

Schedule by Funding Source	Actual Thru FY 2021/22	FY 2022/23 As of 2/2023	FY 2023/24	FY 2024/25	FY 2025/26	FY 2026/27	FY 2027/28	Total
304 - Capital Const.	-	-	1,275,000	-	-	-	-	1,275,000
	-	-	-	-	-	-	-	-
	-	-	-	-	-	-	-	-
	-	-	-	-	-	-	-	-
	-	-	-	-	-	•	-	-
Total	\$ -	\$ -	\$ 1,275,000	\$ -	\$ -	\$ -	\$ -	\$ 1,275,000

 Est. Start Date
 07/01/23
 Actual thru FY 2021/22
 \$

 Est. Completion Date
 06/30/24
 FY 2022/23 Budget as of 2/2023
 \$

 Project Manager
 Matt McClure
 FY 2024 - FY 2028 Projected Funding
 \$ 1,275,000

Public Services Department Estimated Total Project Cost \$ 1,275,000

Facility Improvement

Reserve Apparatus Storage







Reserve Apparatus Storage

45455

Location

Fire Station 24 (#2) - 3401 Crest Drive

Description / Justification

Install a 30' x 70' metal building with 2 roll up doors and 1 man door. Current facilities are unable to house all fire apparatus and support vehicles.

Schedule by Cost Element	Actual Thru FY 2021/22	FY 2022/23 As of 2/2023	FY 2023/24	FY 2024/25	FY 2025/26	FY 2026/27	FY 2027/28	Total
Land / ROW	-	-	-	-	-	-	-	•
Planning / Design	-	-	-	-	-	-	-	-
Construction	-	118,500	20,600	-	-	-	-	139,100
Misc.	-	-	-	-	-	-	-	-
Contingency 15%	-	17,800	3,100	-	-	-	-	20,900
Total	\$ -	\$ 136,300	\$ 23,700	\$ -	\$ -	\$ -	\$ -	\$ 160,000

Schedule by Funding Source	Actual Thru FY 2021/22	FY 2022/23 As of 2/2023	FY 2023/24	FY 2024/25	FY 2025/26	FY 2026/27	FY 2027/28	Total
304 - Capital Const.	-	136,300	23,700	-	-	-	-	160,000
	-	-	-	-	-	-	-	-
	-	-	-	-	-	-	-	-
	-	-	-	-	-	-	-	-
	-	-	-	-	-	-	-	-
Total	\$ -	\$ 136,300	\$ 23,700	\$ -	\$ -	\$ -	\$ -	\$ 160,000

 Est. Start Date
 07/01/22
 Actual thru FY 2021/22
 \$

 Est. Completion Date
 06/30/24
 FY 2022/23 Budget as of 2/2023
 \$ 136,300

 Project Manager
 Matt McClure
 FY 2024 - FY 2028 Projected Funding
 \$ 23,700

Public Services Department Estimated Total Project Cost \$ 160,000

This page is intentionally left blank.



Capital Improvement Plan

Roadway Improvement Projects



Roadway Improvement Projects King Rd Park Dr Sierra College Delmar Park Dr Sunset Whitney Recreation Area Sierra College cklin Rd Highland Reserve Nor 65 d Oaks ourse Antelope Creek E3

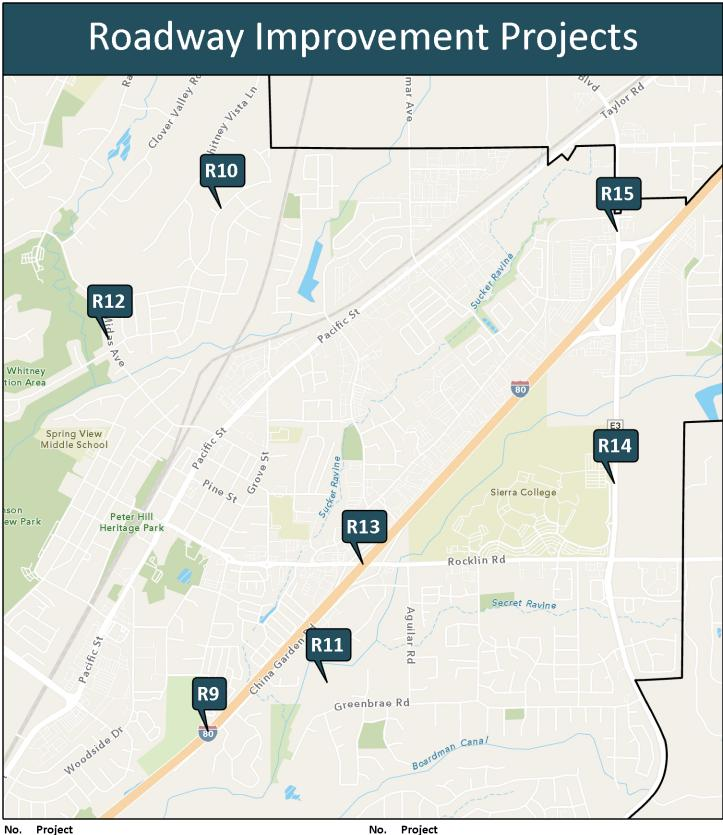
No. Project

- R1 ADA Transition Program HUD Specific Areas

 ADA Transition Program Non-HUD Specific Areas Citywide
- R2 Aguilar Road Improvements
 Annual Road Maintenance Citywide

No. Project

- R3 Blue Oaks Pedestrian Crossing Citywide Roadway Resurfacing - Citywide
- R4 Five Star Blvd. and Destiny Dr. Reconstruction
- R5 Granite Drive Median





R9 I-80 Westbound Auxiliary Lane

Mission Hills Reconstruction Phase IV R10

Monument Springs Bridge

Pavement Rehabilitation - Citywide

No. **Project**

- R12 Placer County Water Agency Roadway Improvements
- Rocklin Rd / Sierra College Corridor Multimodal Enhancements R13
- Sierra College Blvd. Roadway Rehabilitation
- Sierra College Blvd. Widening (Schriber Way to Dominguez Rd)

This page is intentionally left blank.



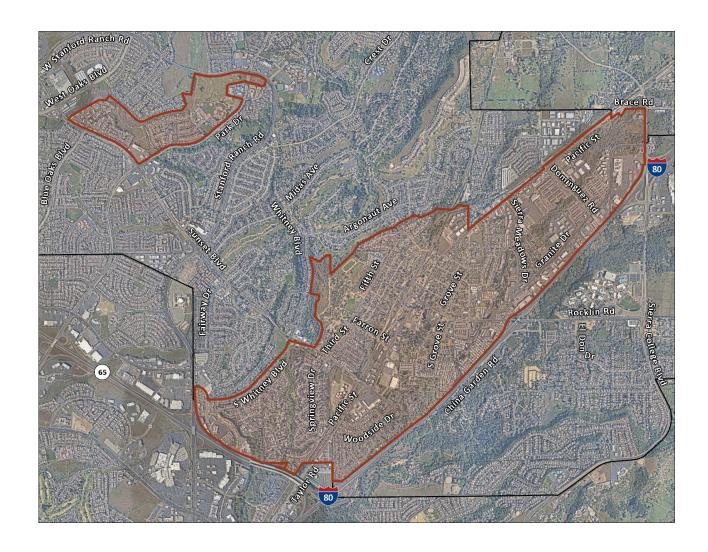
ROADWAY IMPROVEMENT PROJECTS

Summary by Cost Element and Funding Source

Schedule by Cost Element	Actual Thru FY 2021/22	FY 2022/23 As of 2/2023	FY 2023/24	FY 2024/25	FY 2025/26	FY 2026/27	FY 2027/28	Total
Land / ROW	-	-	400,000	-	-	-	-	400,000
Planning / Design	1,474,400	2,001,300	3,390,000	-	-	525,000	-	7,390,700
Construction	-	1,091,900	8,427,900	18,809,200	19,364,400	5,917,500	1,569,600	55,180,500
Misc.	-	-	-	-	-	-	-	-
Contingency 15%	-	163,800	971,600	2,821,300	2,904,500	887,500	235,400	7,984,100
Total	\$ 1,474,400	\$ 3,257,000	\$ 13,189,500	\$ 21,630,500	\$ 22,268,900	\$ 7,330,000	\$ 1,805,000	\$ 70,955,300

Schedule by Funding Source	Actual Thru FY 2021/22	FY 2022/23 As of 2/2023	FY 2023/24	FY 2024/25	FY 2025/26	FY 2026/27	FY 2027/28	Total
100 - General Fund	-	-	-	145,000	-	-	-	145,000
201 - Gas Tax	-	405,000	-	405,000	405,000	405,000	405,000	2,025,000
205 - SB1 / RMRA	-	-	702,800	500,000	500,000	500,000	500,000	2,702,800
210 - SB325 Sales Tax	182,800	1,165,500	5,221,100	4,153,600	3,808,900	700,000	700,000	15,931,900
212 - Bike/Ped	-	-	100,000	-	-	-	-	100,000
240 - Streets Grants	1,267,400	1,471,300	5,470,500	6,326,900	2,355,000	525,000	-	17,416,100
257 - CDBG HUD	-	185,200	195,100	200,000	200,000	200,000	200,000	1,180,300
302 - Traffic Circ. Impact	24,200	30,000	1,500,000	8,750,000	-	-	-	10,304,200
Unfunded	-	-	-	1,150,000	15,000,000	5,000,000	-	21,150,000
Total	\$ 1,474,400	\$ 3,257,000	\$ 13,189,500	\$ 21,630,500	\$ 22,268,900	\$ 7,330,000	\$ 1,805,000	\$ 70,955,300

ADA Transition Program – HUD Specific Areas







ADA Transition Program - HUD Specific Areas

69628

Location

Housing and Urban Development (HUD) approved areas

Description / Justification

Upgrade existing curbs, gutters, and sidewalks for ADA compliance.

Schedule by Cost Element	Actual Thru FY 2021/22	FY 2022/23 As of 2/2023	FY 2023/24	FY 2024/25	FY 2025/26	FY 2026/27	FY 2027/28	Total
Land / ROW	-	-	-	-	-	-	-	-
Planning / Design	-	-	-	-	-	-	-	-
Construction	-	161,000	169,700	173,900	173,900	173,900	173,900	1,026,300
Misc.	-	-	-	-	-	-	-	-
Contingency 15%	-	24,200	25,400	26,100	26,100	26,100	26,100	154,000
Total	N/A	\$ 185,200	\$ 195,100	\$ 200,000	\$ 200,000	\$ 200,000	\$ 200,000	\$ 1,180,300

Schedule by Funding Source	Actual Thru FY 2021/22	FY 2022/23 As of 2/2023	FY 2023/24	FY 2024/25	FY 2025/26	FY 2026/27	FY 2027/28	Total
257 - HUD / CDBG	-	185,200	195,100	200,000	200,000	200,000	200,000	1,180,300
	-	-	-	-	-	-	-	-
	-	-	-	-	-	-	-	-
	-	-	-	-	-	-	-	-
	-	-	-	-	-	-	-	-
Total	N/A	\$ 185,200	\$ 195,100	\$ 200,000	\$ 200,000	\$ 200,000	\$ 200,000	\$ 1,180,300

^{*} New Project Code Assigned Per Grant Award/Year.

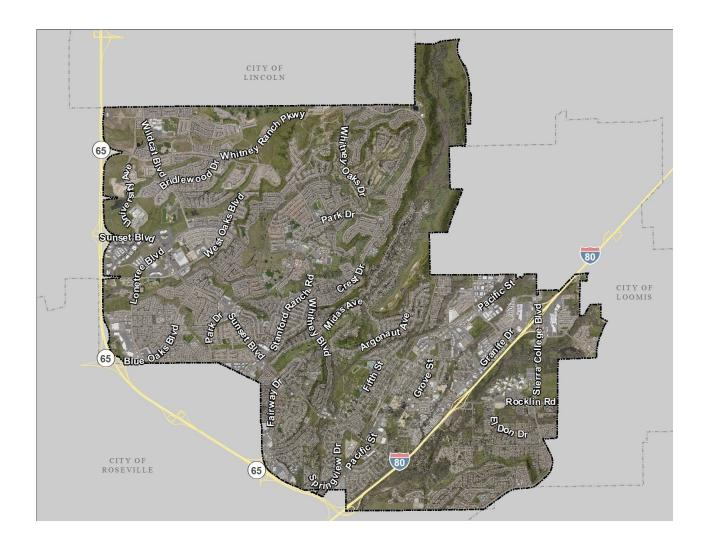
Est. Start Date Ongoing Actual thru FY 2021/22 Ongoing

Est. Completion Date Ongoing FY 2022/23 Budget as of 2/2023 \$ 185,200

Project Manager Rick Lawrence FY 2024 - FY 2028 Projected Funding \$ 995,100

Public Services Department Estimated Total Project Cost \$ 1,180,300

ADA Transition Program – Non-HUD Areas







ADA Transition Program - Non HUD Areas

45295

Location

Citywide

Description / Justification

Upgrade existing curbs, gutters, and sidewalks for ADA compliance.

Schedule by Cost Element	Actual Thru FY 2021/22	FY 2022/23 As of 2/2023	FY 2023/24	FY 2024/25	FY 2025/26	FY 2026/27	FY 2027/28	Total
Land / ROW	-	-	-	-	-	-	-	•
Planning / Design	-	-	-	-	-	-	-	-
Construction	-	181,600	217,000	260,900	260,900	260,900	260,900	1,442,200
Misc.	-	-	-	-	-	-	-	-
Contingency 15%	-	27,200	32,500	39,100	39,100	39,100	39,100	216,100
Total	N/A	\$ 208,800	\$ 249,500	\$ 300,000	\$ 300,000	\$ 300,000	\$ 300,000	\$ 1,658,300

Schedule by Funding Source	Actual Thru FY 2021/22	FY 2022/23 As of 2/2023	FY 2023/24	FY 2024/25	FY 2025/26	FY 2026/27	FY 2027/28	Total
210 - Sales Tax	-	208,800	249,500	300,000	300,000	300,000	300,000	1,658,300
	-	-	-	-	-	-	-	-
	-	-	-	-	-	-	-	-
	-	-	-	-	-	-	-	-
	-	-	-	-	-	-	-	-
Total	N/A	\$ 208,800	\$ 249,500	\$ 300,000	\$ 300,000	\$ 300,000	\$ 300,000	\$ 1,658,300

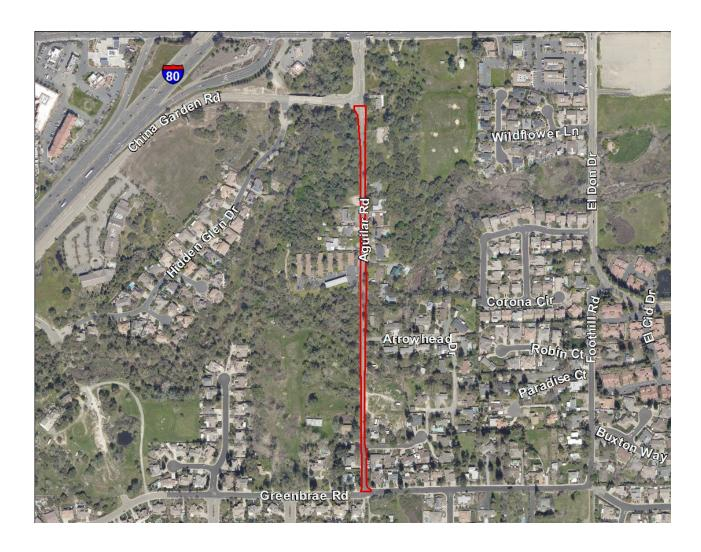
Est. Start Date Ongoing Actual thru FY 2021/22 Ongoing

Est. Completion Date Ongoing FY 2022/23 Budget as of 2/2023 \$ 208,800

Project Manager Rick Lawrence FY 2024 - FY 2028 Projected Funding \$ 1,449,500

Public Services Department Estimated Total Project Cost \$ 1,658,300

Aguilar Road Improvements







Aguilar Road Improvements

50104

Location

Aguilar Road between China Garden Road and Greenbrae Road

Description / Justification

Aguilar Road Improvements include road resurfacing, installation of curb, gutter, sidewalk, and drainage improvements. Aguilar Road is a substandard road, these enhancements will improve pedestrian and bicycle traffic. A residential development project (Rocklin Meadows) is conditioned to install a large section of frontage improvements along the west side of Aguilar Road. This project would continue those improvements up to China Garden Road.

Schedule by Cost Element	Actual Thru FY 2021/22	FY 2022/23 As of 2/2023	FY 2023/24	FY 2024/25	FY 2025/26	FY 2026/27	FY 2027/28	Total
Land / ROW	-	-	400,000	-	-	-	-	400,000
Planning / Design	155,000	500,000	-	-	-	-	-	655,000
Construction	-	-	-	1,013,000	-	-	-	1,013,000
Misc.	-	-	-	-	-	-	-	-
Contingency 15%	-	-	-	152,000	-	-	-	152,000
Total	\$ 155,000	\$ 500,000	\$ 400,000	\$ 1,165,000	\$ -	\$ -	\$ -	\$ 2,220,000

Schedule by Funding Source	Actual Thi FY 2021/2		Y 2022/23 As of 2/2023	FY	2023/24	FY 2024/25	FY 2025/26	FY 2026/27	FY 2027/28	Total
210 - Sales Tax	155,00	0	500,000		300,000	1,165,000	-	-	-	2,120,000
212 - Bike / Ped		-	-		100,000	-	-	-	-	100,000
		-	-		-	-	-	-	-	-
		-	-		-	-	-	-	-	-
		-	-		-	-	-	-	-	-
Total	\$ 155,00	0 \$	500,000	\$	400,000	\$ 1,165,000	\$ -	\$ -	\$ -	\$ 2,220,000

 Est. Start Date
 05/15/22
 Actual thru FY 2021/22
 \$ 155,000

 Est. Completion Date
 06/30/25
 FY 2022/23 Budget as of 2/2023
 \$ 500,000

 Project Manager
 To Be Assigned
 FY 2024 - FY 2028 Projected Funding
 \$ 1,565,000

Community Development Department Estimated Total Project Cost \$ 2,220,000

Annual Road Maintenance Program







Annual Road Maintenance Program

50007

Location

Citywide

Description / Justification

This is a yearly cost for road maintenance throughout the City to extend the original construction life of road pavement; thereby saving the City major paving costs. City roads are prioritized according to the Pavement Condition Index.

Schedule by Cost Element	Actual Thru FY 2021/22	FY 2022/23 As of 2/2023	FY 2023/24	FY 2024/25	FY 2025/26	FY 2026/27	FY 2027/28	Total
Land / ROW	-	-	-	-	-	-	-	•
Planning / Design	-	-	-	-	-	-	-	-
Construction	-	749,300	700,000	1,134,800	1,134,800	1,134,800	1,134,800	5,988,500
Misc.	-	-	-	-	-	-	-	-
Contingency 15%	-	112,400	105,000	170,200	170,200	170,200	170,200	898,200
Total	N/A	\$ 861,700	\$ 805,000	\$ 1,305,000	\$ 1,305,000	\$ 1,305,000	\$ 1,305,000	\$ 6,886,700

Schedule by Funding Source	Actual Thru FY 2021/22	FY 2022/23 As of 2/2023	FY 2023/24	FY 2024/25	FY 2025/26	FY 2026/27	FY 2027/28	Total
201 - Gas Tax	-	405,000	-	405,000	405,000	405,000	405,000	2,025,000
210 - Sales Tax	-	456,700	805,000	400,000	400,000	400,000	400,000	2,861,700
205 - SB1 RMRA	-	-	-	500,000	500,000	500,000	500,000	2,000,000
	-	-	-	-	-	-	-	-
	-	-	-	-	-	-	-	-
Total	N/A	\$ 861,700	\$ 805,000	\$ 1,305,000	\$ 1,305,000	\$ 1,305,000	\$ 1,305,000	\$ 6,886,700

Est. Start Date Ongoing Actual thru FY 2021/22 Ongoing

Est. Completion Date Ongoing FY 2022/23 Budget as of 2/2023 \$ 861,700

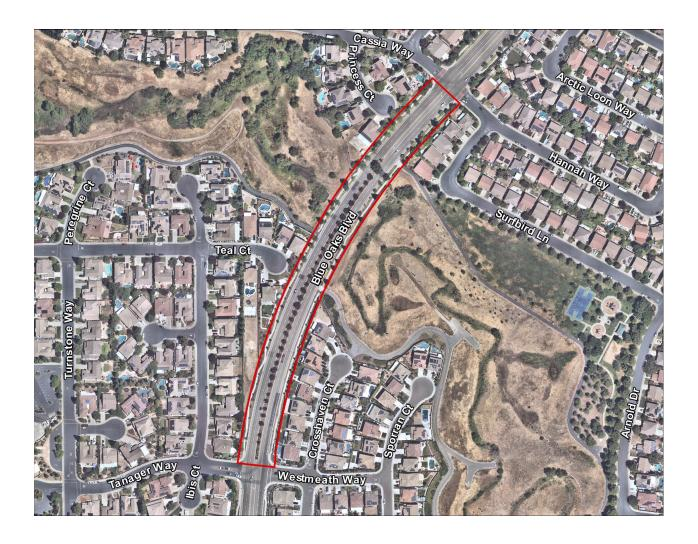
Project Manager Rick Lawrence FY 2024 - FY 2028 Projected Funding \$ 6,025,000

Public Services Department

6,886,700

Estimated Total Project Cost \$

Blue Oaks Pedestrian Crossing







Blue Oaks Pedestrian Crossing

50177

Location

Along Blue Oaks Blvd. between Cassia Way and Tanager Way

Description / Justification

The installation of a pedestrian hybrid beacon system to connect both sides of the bike trail system along Blue Oaks Blvd. This location is such that the public crosses directly over the landscape median versus going to the nearest marked crosswalks, which are over 1,500 ft away in either direction. It will also create trail connectivity in addition to a safe crossing point.

Schedule by Cost Element	 ual Thru 2021/22	FY 2022/23 As of 2/2023	FY	2023/24	FY 2024/25	FY 2025/26	FY 2026/27	FY 2027/28	Tota	al
Land / ROW	-	-			1	-	-	-		
Planning / Design	27,800	-			-	-	-	-	2	27,800
Construction	-	-		289,500	-	-	-	-	28	39,500
Misc.	-	-			-	-	-	-		
Contingency 15%	-	-		43,500	-	-	-	-	4	13,500
Total	\$ 27,800	\$ -	\$	333,000	\$ -	\$ -	\$ -	\$ -	\$ 36	50,800

Schedule by Funding Source	Actual Thru FY 2021/22	FY 2022/23 As of 2/2023	FY 2023/24	FY 2024/25	FY 2025/26	FY 2026/27	FY 2027/28	Total
210 - Sales Tax	27,800	-	333,000	-	-	-	-	360,800
	-	-	-	-	-	-	-	-
	-	-	-	-	-	-	-	-
	-	-	-	-	-	-	-	-
	-	-	-	-	-	-	-	-
Total	\$ 27,800	\$ -	\$ 333,000	\$ -	\$ -	\$ -	\$ -	\$ 360,800

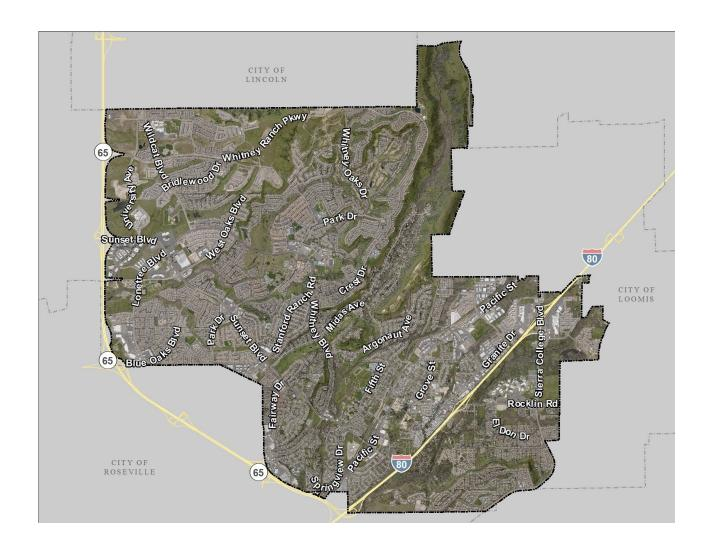
 Est. Start Date
 02/01/24
 Actual thru FY 2021/22
 \$ 27,800

 Est. Completion Date
 05/31/24
 FY 2022/23 Budget as of 2/2023
 \$

 Project Manager
 To Be Assigned
 FY 2024 - FY 2028 Projected Funding
 \$ 333,000

Community Development Department Estimated Total Project Cost \$ 360,800

Citywide Roadway Resurfacing





Citywide Roadway Resurfacing

50004

Location

Segments of Sunset Blvd., Park Drive, Blue Oaks Drive, Pacific Street, Rocklin Road, and Sierra College Blvd.

Description / Justification

Micropave roadway segments. Asphalt dig outs and ADA improvements have been completed in preparation for the resurfacing of these arterial roadways. New striping will incorporate aspects of the City Council-approved Local Roadway Safety Plan such as green bike lanes near identified paths of travel to schools, parks and commercial centers.

Schedule by Cost Element	Actual Thru FY 2021/22	FY 2022/23 As of 2/2023	FY 2023/24	FY 2024/25	FY 2025/26	FY 2026/27	FY 2027/28	Total
Land / ROW	-	-	-	-	-	-	1	-
Planning / Design	-	-	-	-	-	-	-	-
Construction	-	-	-	-	2,043,500	-	-	2,043,500
Misc.	-	-	-	-	-	-	-	-
Contingency 15%	-	-	-	•	306,500	-	-	306,500
Total	\$ -	\$ -	\$ -	\$ -	\$ 2,350,000	\$ -	\$ -	\$ 2,350,000

Schedule by Funding Source	Actual Thru FY 2021/22	FY 2022/23 As of 2/2023	FY 2023/24	FY 2024/25	FY 2025/26	FY 2026/27	FY 2027/28	Total
240 - RSTP (Grant)	-	-	-	-	2,350,000	-	-	2,350,000
	-	-	-	-	-	-	-	-
	-	-	-	-	-	-	-	-
	-	-	-	-	-	-	-	-
	-	-	-	-	-	-	-	-
Total	\$ -	\$ -	\$ -	\$ -	\$ 2,350,000	\$ -	\$ -	\$ 2,350,000

Est. Start Date TBD Actual thru FY 2021/22 \$ Est. Completion Date TBD FY 2022/23 Budget as of 2/2023 \$ -

Project Manager To Be Assigned FY 2024 - FY 2028 Projected Funding \$ 2,350,000

Community Development Department Estimated Total Project Cost \$ 2,350,000

Five Star Blvd. and Destiny Drive Reconstruction





Five Star Blvd. and Destiny Drive Reconstruction

50049

Location

Five Star Blvd. from Stanford Ranch Road to the end and Destiny Drive from Five Star Blvd. to the end

Description / Justification

There are several failed sections of asphalt on Five Star Blvd. and Destiny Drive that, if not addressed, could potentially become a safety hazard for the public.

Schedule by Cost Element	Actual Thru FY 2021/22	FY 2022/23 As of 2/2023	FY 2023/24	FY 2024/25	FY 2025/26	FY 2026/27	FY 2027/28	Total
Land / ROW	-	-	-	-	-	-	-	•
Planning / Design	-	-	15,000	-	-	-	-	15,000
Construction	-	-	1,130,500	-	-	-	-	1,130,500
Misc.	-	-	-	-	-	-	-	-
Contingency 15%	-	-	169,500	•	-	•	-	169,500
Total	\$ -	\$ -	\$ 1,315,000	\$ -	\$ -	\$ -	\$ -	\$ 1,315,000

Schedule by Funding Source	Actual Thru FY 2021/22	FY 2022/23 As of 2/2023	FY 2023/24	FY 2024/25	FY 2025/26	FY 2026/27	FY 2027/28	Total
210 - Sales Tax	-	-	1,315,000	-	-	-	-	1,315,000
	-	-	-	-	-	-	-	-
	-	-	-	-	-	-	-	-
	-	-	-	-	-	-	-	-
	-	-	-	-	-	-	-	-
Total	\$ -	\$ -	\$ 1,315,000	\$ -	\$ -	\$ -	\$ -	\$ 1,315,000

 Est. Start Date
 07/01/23
 Actual thru FY 2021/22
 \$

 Est. Completion Date
 06/30/24
 FY 2022/23 Budget as of 2/2023
 \$

 Project Manager
 To Be Assigned
 FY 2024 - FY 2028 Projected Funding
 \$ 1,315,000

Community Development Department Estimated Total Project Cost \$ 1,315,000

Granite Drive Median







Granite Drive Median 50012

Location

Granite Drive from Dominguez Road to Sierra College Blvd. (4000 feet)

Description / Justification

Construct and landscape a median that includes double arched light poles to promote traffic safety by limiting the movements to businesses and housing along Granite Drive. The lighting scheme and landscaping design will enhance the aesthetics of the Granite Drive corridor.

Schedule by Cost Element	Actual Thru FY 2021/22	FY 2022/23 As of 2/2023	FY 2023/24	FY 2024/25	FY 2025/26	FY 2026/27	FY 2027/28	Total
Land / ROW	-	-	-	-	-	-	-	
Planning / Design	-	-	-	-	-	-	-	-
Construction	-	-	-	126,100	749,000	-	-	875,100
Misc.	-	-	-	-	-	-	-	-
Contingency 15%	-	-	-	18,900	112,300	-	-	131,200
Total	\$ -	\$ -	\$ -	\$ 145,000	\$ 861,300	\$ -	\$ -	\$ 1,006,300

Schedule by Funding Source	Actual Thru FY 2021/22	FY 2022/23 As of 2/2023	FY 2023/24	FY 2024/25	FY 2025/26	FY 2026/27	FY 2027/28	Total
100 - General Fund	-	-	-	145,000	-	-	-	145,000
210 - Sales Tax	-	-	-	-	856,300	-	-	856,300
240 - Developer	-	-	-	-	5,000	-	-	5,000
	-	-	-	-	-	-	-	-
	-	-	-	-	-	-	-	-
Total	\$ -	\$ -	\$ -	\$ 145,000	\$ 861,300	\$ -	\$ -	\$ 1,006,300

Est. Start Date TBD by Development Actual thru FY 2021/22 \$ Est. Completion Date Project Manager To Be Assigned FY 2024 - FY 2028 Projected Funding \$ 1,006,300

Community Development Department Estimated Total Project Cost \$ 1,006,300

I-80 Westbound Auxiliary Lane







I-80 Westbound Auxiliary Lane

50161

Location

Westbound I-80 from Rocklin Road to Highway 65 (4,500 ft)

Description / Justification

Construct auxiliary lane from the termination of the acceleration lane from the westbound on-ramp to the Highway 65 off-ramp.

Schedule by Cost Element	Actual Thru FY 2021/22	FY 2022/23 As of 2/2023	FY 2023/24	FY 2024/25	FY 2025/26	FY 2026/27	FY 2027/28	Total
Land / ROW	-	-	-	-	-	-	-	-
Planning / Design	-	600,000	275,000	-	-	525,000	-	1,400,000
Construction	-	-	-	-	-	-	-	9,600,000
Misc.	-	-	-	-	-	-	-	-
Contingency 15%	-	-	-	-	-	-	-	-
Total	\$ -	\$ 600,000	\$ 275,000	\$ -	\$ -	\$ 525,000	\$ -	\$ 11,000,000

Schedule by Funding Source	Actual Thru FY 2021/22	FY 2022/23 As of 2/2023	FY 2023/24	FY 2024/25	FY 2025/26	FY 2026/27	FY 2027/28	Total
240 - SPRTA Funded	-	600,000	275,000	-	-	525,000	-	1,400,000
Unfunded Future Years	-	-	-	-	-	-	-	9,600,000
	-	-	-	-	-	-	-	-
	-	-	-	-	-	-	-	-
	-	-	-	-	-	-	-	-
Total	\$ -	\$ 600,000	\$ 275,000	\$ -	\$ -	\$ 525,000	\$ -	\$ 11,000,000

Unfunded \$ 9,600,000

Est. Start Date 02/01/23 Actual thru FY 2021/22 \$ Est. Completion Date TBD FY 2022/23 Budget as of 2/2023 \$ 600,000

Project Manager To Be Assigned FY 2024 - FY 2028 Projected Funding \$ 800,000

Community Development Department Estimated Total Project Cost \$ 11,000,000

Mission Hills Reconstruction (Multiple Phases)





Mission Hills Reconstruction Phase IV

50154

Location

Various streets in the Mission Hills, Hillside, and Argonaut area

Description / Justification

Current pavement is beyond preventative maintenance and past its useful life. This project will remove and replace 3" of asphalt on various streets in the Mission Hills, Hillside, and Argonaut areas.

Schedule by Cost Element	Actual Thru FY 2021/22	FY 2022/23 As of 2/2023	FY 2023/24	FY 2024/25	FY 2025/26	FY 2026/27	FY 2027/28	Total
Land / ROW	-	-	-	-	-	-	1	-
Planning / Design	-	-	-	-	-	-	-	-
Construction	-	-	611,100	-	-	-	-	611,100
Misc.	-	-	-	-	-	-	-	-
Contingency 15%	-	-	91,700	•	-	-	-	91,700
Total	\$ -	\$ -	\$ 702,800	\$ -	\$ -	\$ -	\$ -	\$ 702,800

Schedule by Funding Source	Actual Thru FY 2021/22	FY 2022/23 As of 2/2023	FY 2023/24	FY 2024/25	FY 2025/26	FY 2026/27	FY 2027/28	Total
205 - SB1 RMRA	-	-	702,800	-	-	-	-	702,800
	-	-	-	-	-	-	-	-
	-	-	-	-	-	-	-	-
	-	-	-	-	-	-	-	-
	-	-	-	•	-	•	-	-
Total	\$ -	\$ -	\$ 702,800	\$ -	\$ -	\$ -	\$ -	\$ 702,800

Est. Start Date 08/15/23 Actual thru FY 2021/22 \$

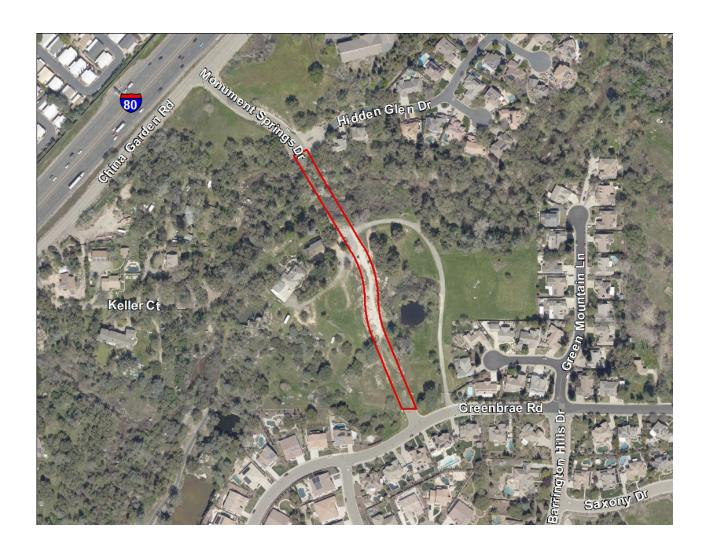
Est. Completion Date 05/31/24 FY 2022/23 Budget as of 2/2023 \$

Project Manager Rick Lawrence FY 2024 - FY 2028 Projected Funding \$

Public Services Department Estimated Total Project Cost \$ 702,800

702,800

Monument Springs Bridge







Monument Springs Bridge

50173

Location

Greenbrae Road to Monument Springs Drive over Secret Ravine

Description / Justification

The developers of Granite Lake Estates, Vista Oaks, and Highlands Parcel A are conditioned to construct a steel truss bridge with connecting roadway improvements before any additional building permits can be approved. Funds will be used for the construction of Monument Springs Bridge.

Schedule by Cost Element	Actual Thru FY 2021/22	FY 2022/23 As of 2/2023	FY 2023/24	FY 2024/25	FY 2025/26	FY 2026/27	FY 2027/28	Total
Land / ROW	-	-	-	-	-	-	-	-
Planning / Design	-	-	-	-	-	-	-	-
Construction	-	-	1,500,000	-	-	-	-	1,500,000
Misc.	-	-	-	-	-	-	-	-
Contingency 15%	-	-	-	•	-	-	-	-
Total	\$ -	\$ -	\$ 1,500,000	\$ -	\$ -	\$ -	\$ -	\$ 1,500,000

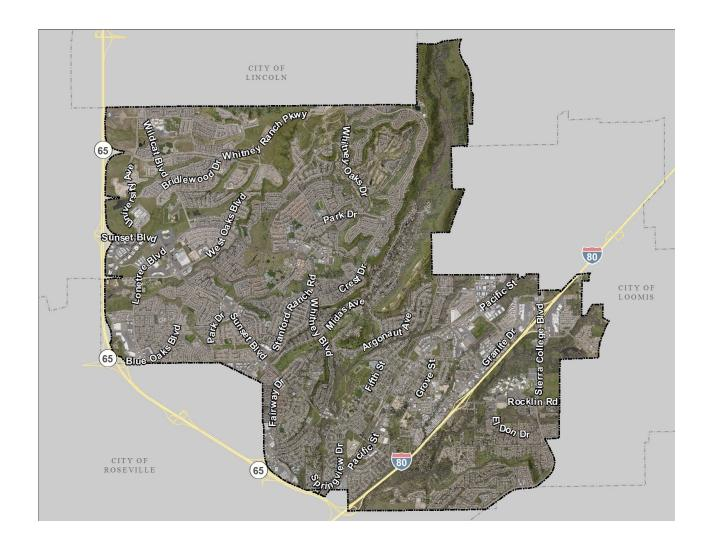
Schedule by Funding Source	Actual Thru FY 2021/22	FY 2022/23 As of 2/2023	FY 2023/24	FY 2024/25	FY 2025/26	FY 2026/27	FY 2027/28	Total
302 - Traffic Circul.	-	-	1,500,000	-	-	-	-	1,500,000
	-	-	-	-	-	-	-	-
	-	-	-	-	-	-	-	-
	-	-	-	-	-	-	-	-
	-	-	-	-	-	-	-	-
Total	\$ -	\$ -	\$ 1,500,000	\$ -	\$ -	\$ -	\$ -	\$ 1,500,000

Est. Start Date Contingent on Developer Actual thru FY 2021/22 \$
Est. Completion Date Contingent on Developer FY 2022/23 Budget as of 2/2023 \$
Project Manager To Be Assigned FY 2024 - FY 2028 Projected Funding \$ 1,500,000

Community Development Department

Estimated Total Project Cost \$ 1,500,000

Pavement Rehabilitation







Pavement Rehabilitation 50005

Location

Citywide

Description / Justification

Degraded asphalt to be removed and replaced, and other road rehabilitation techniques, on arterials and collectors in order to preserve the roadways and prevent more costly repairs and rehabilitation in the coming years.

Construction is currently scheduled for FY2023/24 and FY2024/25. However, if the FY2024/25 funding becomes available sooner, construction could be completed in FY2023/24.

Schedule by Cost Element	Actual Thru FY 2021/22	FY 2022/23 As of 2/2023	FY 2023/24	FY 2024/25	FY 2025/26	FY 2026/27	FY 2027/28	Total
Land / ROW	-	-	-	-	-	-	-	-
Planning / Design	103,200	21,300	-	-	-	-	-	124,500
Construction	-	-	1,672,200	1,066,900	-	-	-	2,739,100
Misc.	-	-	-	-	-	-	-	-
Contingency 15%	-	-	228,300	160,000	-	-	-	388,300
Total	\$ 103,200	\$ 21,300	\$ 1,900,500	\$ 1,226,900	\$ -	\$ -	\$ -	\$ 3,251,900

Schedule by Funding Source	tual Thru 2021/22	FY 2022/23 As of 2/2023	FY 2023/24	FY 2024/25	FY 2025/26	FY 2026/27	FY 2027/28	Total
240 - RSTP (Grant)	103,200	21,300	1,750,500	1,226,900	-	-	-	3,101,900
210 - Sales Tax	-	-	150,000	-	-	-	-	150,000
	-	-	-	-	-	-	-	-
	-	-	-	-	-	-	-	-
	-	-	-	-	-	-	-	-
Total	\$ 103,200	\$ 21,300	\$ 1,900,500	\$ 1,226,900	\$ -	\$ -	\$ -	\$ 3,251,900

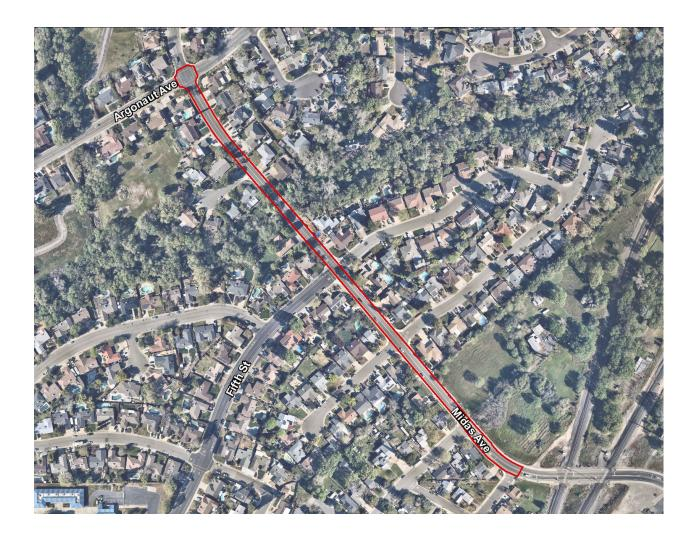
 Est. Start Date
 02/01/21
 Actual thru FY 2021/22
 \$ 103,200

 Est. Completion Date
 06/30/25
 FY 2022/23 Budget as of 2/2023
 \$ 21,300

 Project Manager
 To Be Assigned
 FY 2024 - FY 2028 Projected Funding
 \$ 3,127,400

Community Development Department Estimated Total Project Cost \$ 3,251,900

Placer County Water Agency Roadway Improvements





Placer County Water Agency Roadway Improvements

50174

Location

Various segments on Midas Avenue

Description / Justification

Placer County Water Agency (PCWA) will be replacing pipeline on segments of Midas Avenue. In cooperation with the City, PCWA will expand the scope of pavement restoration to include the full width of the roadway. The City will reimburse PCWA for needed asphalt dig outs throughout the project area and will also reimburse for non-project related pavement costs (bike lane areas).

Schedule by Cost Element	Actual Thru FY 2021/22	FY 2022/23 As of 2/2023	FY 2023/24	FY 2024/25	FY 2025/26	FY 2026/27	FY 2027/28	Total
Land / ROW	-	-	-	-	-	-	-	•
Planning / Design	-	-	-	-	-	-	-	-
Construction	-	-	300,000	-	-	-	-	300,000
Misc.	-	-	-	-	-	-	-	-
Contingency 15%	-	-	-	-	-	-	-	-
Total	\$ -	\$ -	\$ 300,000	\$ -	\$ -	\$ -	\$ -	\$ 300,000

Schedule by Funding Source	Actual Thru FY 2021/22	FY 2022/23 As of 2/2023	FY 2023/24	FY 2024/25	FY 2025/26	FY 2026/27	FY 2027/28	Total
210 - Sales Tax	-	-	300,000	-	-	-	-	300,000
	-	-	-	-	-	-	-	-
	-	-	-	-	-	-	-	-
	-	-	-	-	-	-	-	-
	-	-	-	-	-	-	-	-
Total	\$ -	\$ -	\$ 300,000	\$ -	\$ -	\$ -	\$ -	\$ 300,000

Est. Start Date TBD by Placer County Water Agency
Est. Completion Date TBD by Placer County Water Agency

Project Manager Rick Lawrence

Public Services Department

Estimated Total Project Cost	\$ 300,000
FY 2024 - FY 2028 Projected Funding	\$ 300,000
FY 2022/23 Budget as of 2/2023	\$ -
Actual thru FY 2021/22	\$ -

Rocklin Road / Sierra College Corridor Multimodal Enhancements





Rocklin Road / Sierra College Corridor Multimodal Enhancements

50162

Location

Eastbound and Westbound on/off ramps at the I-80 and Rocklin Road Interchange

Description / Justification

Improve pedestrian and multimodal facilities within the Rocklin Road / I-80 Interchange corridor to promote connectivity between Sierra College and the surrounding communities. This project will include enhancements that provide for pedestrians and cyclists and will also address interchange inefficiencies to improve transit operations. This project is part of the Capital Improvement Program originally approved by Council on Resolution 2011-125, and each year since, as a way to fund traffic projects to address new development and growth, including Sierra College, which is an important asset to the community and region. Once the environmental studies are complete, this project may be eligible for SB1 grant funding.

Schedule by Cost Element	Actual Thru FY 2021/22	FY 2022/23 As of 2/2023	FY 2023/24	FY 2024/25	FY 2025/26	FY 2026/27	FY 2027/28	Total
Land / ROW	-	-	-	-	-	-	-	-
Planning / Design	1,164,200	850,000	3,100,000	-	-	-	-	5,114,200
Construction	-	-	-	13,043,500	13,043,500	4,347,900	-	30,434,900
Misc.	-	-	-	-	-	-	-	-
Contingency 15%	-	-	-	1,956,500	1,956,500	652,100	-	4,565,100
Total	\$ 1,164,200	\$ 850,000	\$ 3,100,000	\$ 15,000,000	\$ 15,000,000	\$ 5,000,000	\$ -	\$ 40,114,200

Schedule by Funding Source	Actual Thru FY 2021/22	FY 2022/23 As of 2/2023	FY 2023/24	FY 2024/25	FY 2025/26	FY 2026/27	FY 2027/28	Total
240 - SPRTA	1,164,200	850,000	3,100,000	5,100,000	-	-	-	10,214,200
302 - Traffic Impact	-	-	-	8,750,000	-	-	-	8,750,000
*Unfunded	-	-	-	1,150,000	15,000,000	5,000,000	-	21,150,000
	-	-	-	-	-	-	-	-
	-	-	-	-	-	-	•	-
Total	\$ 1,164,200	\$ 850,000	\$ 3,100,000	\$ 15,000,000	\$ 15,000,000	\$ 5,000,000	\$ -	\$ 40,114,200

Est. Start Date 08/01/21 Actual thru FY 2021/22 \$ 1,164,200

Est. Completion Date TBD Based on Funding FY 2022/23 Budget as of 2/2023 \$ 850,000

Project Manager To Be Assigned FY 2024 - FY 2028 Projected Funding \$ 38,100,000

Community Development Department Estimated Total Project Cost \$ 40,114,200

Sierra College Blvd. Roadway Rehabilitation





Project Name Project #

Sierra College Blvd. Roadway Rehabilitation (Multi-Phased)

50091

Location

Sierra College Blvd. from the Loomis Town limit to the Roseville City limit

Description / Justification

Sierra College Blvd. is in need of repair. The type of repairs required will vary depending on the pavement condition within the various segments of roadway.

Schedule by Cost Element	Actual Thru FY 2021/22	FY 2022/23 As of 2/2023	FY 2023/24	FY 2024/25	FY 2025/26	FY 2026/27	FY 2027/28	Total
Land / ROW	-	-	-	-	-	-	-	-
Planning / Design	-	-	-	-	-	-	-	-
Construction	-	-	1,537,900	1,990,100	1,958,800	-	-	5,486,800
Misc.	-	-	-	-	-	-	-	-
Contingency 15%	-	-	230,700	298,500	293,800	•	-	823,000
Total	\$ -	\$ -	\$ 1,768,600	\$ 2,288,600	\$ 2,252,600	\$ -	\$ -	\$ 6,309,800

Schedule by Funding Source	Actual Thru FY 2021/22	FY 2022/23 As of 2/2023	FY 2023/24	FY 2024/25	FY 2025/26	FY 2026/27	FY 2027/28	Total
210 - Sales Tax	-	-	1,768,600	2,288,600	2,252,600	-	-	6,309,800
	-	-	-	-	-	-	-	-
	-	-	-	-	-	-	-	-
	-	-	-	-	-	-	-	-
	-	-	-	-	-	-	-	-
Total	\$ -	\$ -	\$ 1,768,600	\$ 2,288,600	\$ 2,252,600	\$ -	\$ -	\$ 6,309,800

 Est. Start Date
 Summer 2023
 Actual thru FY 2021/22
 \$

 Est. Completion Date
 06/30/26
 FY 2022/23 Budget as of 2/2023
 \$

 Project Manager
 To Be Assigned
 FY 2024 - FY 2028 Projected Funding
 \$ 6,309,800

Community Development Department Estimated Total Project Cost \$ 6,309,800

Roadway Improvement

Sierra College Blvd. Widening (Schriber Way to Dominguez Road)





Project Name Project #

Sierra College Blvd. Widening (Schriber Way to Dominguez Road)

50164

Location

Southbound Sierra College Blvd. from Schriber Way/Rocklin Station Driveway to Dominguez Road/Bass Pro Drive intersection

Description / Justification

Sierra College Blvd. widening and frontage improvements including a third southbound travel lane, bike lane, 12ft auxiliary/right turn lane, curb, gutter, and sidewalk along the Lifehouse Church property. The Rocklin Station project was conditioned to enter into a reimbursement agreement with the City to pay the full cost of frontage improvements along the Lifehouse Church property. The City would construct the improvements and charge the Rocklin Station developer 50% of the cost. The Lifehouse Church owners would dedicate the additional right of way and pay the remaining 50% of the construction cost. The City will pay for the design.

Schedule by Cost Element	 ual Thru 2021/22	FY 2022/23 As of 2/2023	FY	2023/24	FY 2024/25	FY 2025/26	FY 2026/27	FY 2027/28	Total
Land / ROW	-	-			1	-	-	-	-
Planning / Design	24,200	30,000			-	-	-	-	54,200
Construction	-	-		300,000	-	-	-	-	300,000
Misc.	-	-		-	-	-	-	-	-
Contingency 15%	-	-		45,000	-	-	-	-	45,000
Total	\$ 24,200	\$ 30,000	\$	345,000	\$ -	\$ -	\$ -	\$ -	\$ 399,200

Schedule by Funding Source	ual Thru 2021/22	FY 2022/23 As of 2/2023	FY	2023/24	FY 2024/25	FY 2025/26	FY 2026/27	FY 2027/28	Total
240 - Developer	-	-		345,000	-	-	-	-	345,000
302 - Traffic Circ.	24,200	30,000			-	-	-	-	54,200
	-	-		-	-	-	-	-	-
	-	-		-	-	-	-	-	-
	-	-		-	•	-	-	-	-
Total	\$ 24,200	\$ 30,000	\$	345,000	\$ -	\$ -	\$ -	\$ -	\$ 399,200

 Est. Start Date
 11/01/20
 Actual thru FY 2021/22
 \$ 24,200

 Est. Completion Date
 06/30/24
 FY 2022/23 Budget as of 2/2023
 \$ 30,000

 Project Manager
 To Be Assigned
 FY 2024 - FY 2028 Projected Funding
 \$ 345,000

Community Development Department Estimated Total Project Cost \$ 399,200

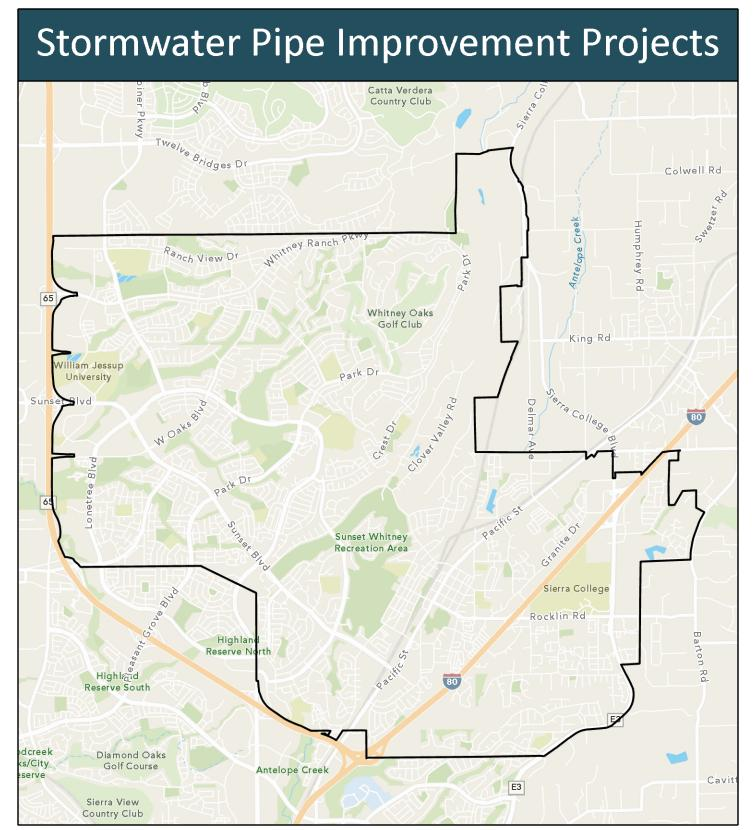
This page is intentionally left blank.



Capital Improvement Plan

Stormwater Pipe Improvement Projects





Project

Stormwater Pipe Replacement Program - Citywide

STORMWATER PIPE IMPROVEMENT PROJECTS


Summary by Cost Element and Funding Source

Schedule by Cost Element	Actual Thru FY 2021/22	FY 2022/23 As of 2/2023	FY 2023/24	FY 2024/25	FY 2025/26	FY 2026/27	FY 2027/28	Total
Land / ROW	-	-	-	-	-	-	-	-
Planning / Design	-	-	-	-	-	-	-	-
Construction	-	400,000	550,000	550,000	550,000	550,000	550,000	3,150,000
Misc.	-	-	-	-	-	-	-	-
Contingency 15%	-	60,000	82,500	82,500	82,500	82,500	82,500	472,500
Total	\$ -	\$ 460,000	\$ 632,500	\$ 632,500	\$ 632,500	\$ 632,500	\$ 632,500	\$ 3,622,500

Schedule by Funding Source	Actual Thru FY 2021/22	FY 2022/23 As of 2/2023	FY 2023/24	FY 2024/25	FY 2025/26	FY 2026/27	FY 2027/28	Total
210 - Sales Tax	-	460,000	632,500	632,500	632,500	632,500	632,500	3,622,500
	-	-	-	-	-	-	-	-
	-	-	-	-	-	-	-	-
	-	-	-	-	-	-	-	-
	-	-	-	-	-	-	-	-
Total	\$ -	\$ 460,000	\$ 632,500	\$ 632,500	\$ 632,500	\$ 632,500	\$ 632,500	\$ 3,622,500

Stormwater Pipe Improvement

Stormwater Pipe Replacement Program





Stormwater Pipe Improvement

Project Name Project #

Stormwater Pipe Replacement Program

50139

Location

Citywide

Description / Justification

Repair and replace existing corrugated metal drainage pipe at various locations within the City's storm drain system. The stormwater assessment report has identified major outfall work and other pipes that are reaching the end of their life-cycle.

Schedule by Cost Element	Actual Thru FY 2021/22	FY 2022/23 As of 2/2023	FY 2023/24	FY 2024/25	FY 2025/26	FY 2026/27	FY 2027/28	Total
Land / ROW	-	-	-	-	-	-	-	•
Planning / Design	-	-	-	-	-	-	-	-
Construction	-	400,000	550,000	550,000	550,000	550,000	550,000	3,150,000
Misc.	-	-	-	-	-	-	-	-
Contingency 15%	-	60,000	82,500	82,500	82,500	82,500	82,500	472,500
Total	N/A	\$ 460,000	\$ 632,500	\$ 632,500	\$ 632,500	\$ 632,500	\$ 632,500	\$ 3,622,500

Schedule by Funding Source	Actual Thru FY 2021/22	FY 2022/23 As of 2/2023	FY 2023/24	FY 2024/25	FY 2025/26	FY 2026/27	FY 2027/28	Total
210 - Sales Tax	-	460,000	632,500	632,500	632,500	632,500	632,500	3,622,500
	-	-	-	-	-	-	-	-
	-	-	-	-	-	-	-	-
	-	-	-	-	-	-	-	-
	-	-	-	-	-	-	-	-
Total	N/A	\$ 460,000	\$ 632,500	\$ 632,500	\$ 632,500	\$ 632,500	\$ 632,500	\$ 3,622,500

Est. Start Date Ongoing Actual thru FY 2021/22 Ongoing
Est. Completion Date Ongoing FY 2022/23 Budget as of 2/2023 \$ 460,000
Project Manager Rick Lawrence FY 2024 - FY 2028 Projected Funding \$ 3,162,500

Public Services Department Estimated Total Project Cost \$ 3,622,500

This page is intentionally left blank.

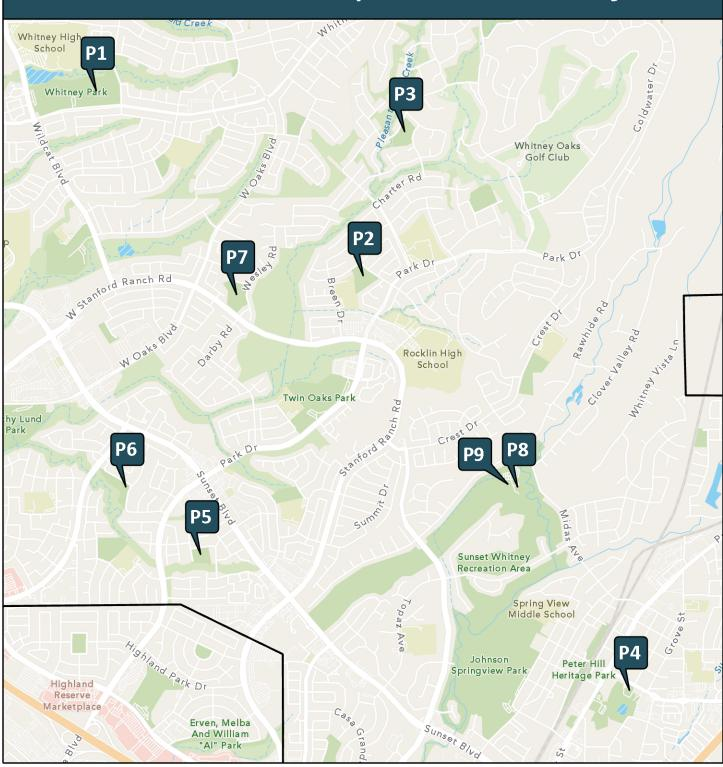


Capital Improvement Plan

Parks and Trails Improvement Projects



Parks and Trails Improvement Projects



- No. Project
- P1 Bike Pump Track
- P2 Breen Park Play Structure Replacement
- P3 Mansion Oaks Park Play Structure Replacement
- P4 Memorial Park Play Structure Replacement
- P5 Night Ridge Park Play Structure Replacement

- No. Project
- P6 Ruhkala Park Play Structure Replacement
- P7 Wesley Park Play Structure Replacement
- P8 Sunset Whitney Recreation Area Improvements
- P9 Sunset Whitney Recreation Area Restrooms

PARKS AND TRAILS IMPROVEMENT PROJECTS

Summary by Cost Element and Funding Source

Schedule by Cost Element	Actual Thru FY 2021/22	FY 2022/23 As of 2/2023	FY 2023/24	FY 2024/25	FY 2025/26	FY 2026/27	FY 2027/28	Total
Land / ROW	-	-	-	-	-	-	-	-
Planning / Design	-	110,000	-	-	-	-	-	110,000
Construction	-	1,480,000	1,000,000	265,000	185,000	370,000	180,000	3,480,000
Misc.	-	75,000	-	-	-	-	-	75,000
Contingency 15%	-	249,800	1	39,800	27,800	55,600	27,000	400,000
Total	\$ -	\$ 1,914,800	\$ 1,000,000	\$ 304,800	\$ 212,800	\$ 425,600	\$ 207,000	\$ 4,065,000

Schedule by Funding Source	Actual Thru FY 2021/22	FY 2022/23 As of 2/2023	FY 2023/24	FY 2024/25	FY 2025/26	FY 2026/27	FY 2027/28	Total
100 - General Fund	-	994,800	1,000,000	92,000	212,800	212,800	207,000	2,719,400
232 - CFD #5	-	-	-	212,800	-	212,800	-	425,600
307 - NW Rocklin Comm.	-	920,000	-	-	-	-	-	920,000
	-	-	-	-	-	-	-	-
	-	-	-	-	-	-	-	-
Total	\$ -	\$ 1,914,800	\$ 1,000,000	\$ 304,800	\$ 212,800	\$ 425,600	\$ 207,000	\$ 4,065,000

Bike Pump Track





Project Name Project #

Bike Pump Track 45225

Location

Whitney Community Park

Description / Justification

Design and build a Bike Pump Track at Whitney Community Park (Phase II), per City Council direction.

Schedule by Cost Element	Actual Thru FY 2021/22	FY 2022/23 As of 2/2023	FY 2023/24	FY 2024/25	FY 2025/26	FY 2026/27	FY 2027/28	Total
Land / ROW	-	-	-	-	-	-	-	-
Planning / Design	-	100,000	-	-	-	-	-	100,000
Construction	-	700,000	-	-	-	-	-	700,000
Misc.	-	-	-	-	-	-	-	-
Contingency 15%	-	120,000	-	•	-	•	-	120,000
Total	\$ -	\$ 920,000	\$ -	\$ -	\$ -	\$ -	\$ -	\$ 920,000

Schedule by Funding Source	Actual Thru FY 2021/22	FY 2022/23 As of 2/2023	FY 2023/24	FY 2024/25	FY 2025/26	FY 2026/27	FY 2027/28	Total
307 - NW Rocklin	-	920,000	-	-	-	-	-	920,000
Comm. Park Fee	-	-	-	-	-	-	-	-
	-	-	-	-	-	-	-	-
	-	-	-	-	-	-	-	-
	-	-	-	-	-	-	-	-
Total	\$ -	\$ 920,000	\$ -	\$ -	\$ -	\$ -	\$ -	\$ 920,000

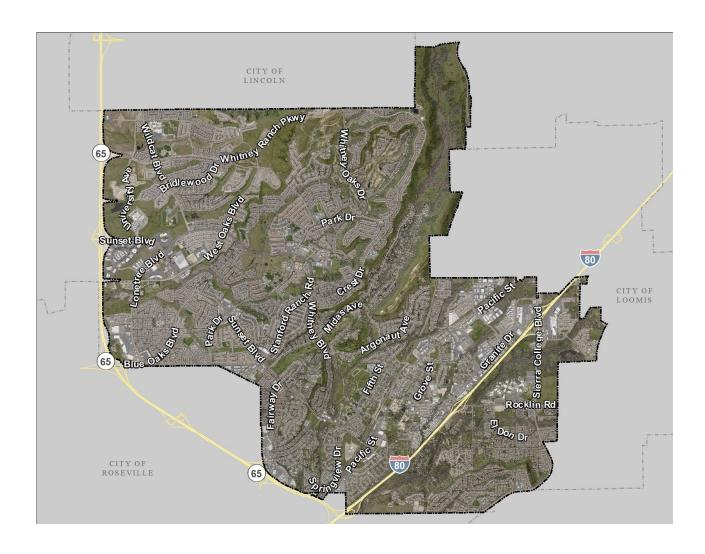
 Est. Start Date
 01/01/24
 Actual thru FY 2021/22
 \$

 Est. Completion Date
 06/30/24
 FY 2022/23 Budget as of 2/2023
 \$ 920,000

 Project Manager
 Shawn Darling
 FY 2024 - FY 2028 Projected Funding
 \$

Parks and Recreation Department Estimated Total Project Cost \$ 920,000

Park Play Structure Replacements







Project Name Project #

Park Play Structure Replacements

10605

Location

Various parks throughout the City

Description / Justification

Replace current play structures at end of useful life.

Playground Replacement Schedule by Park	Actual Thru FY 2021/22	FY 2022/23 As of 2/2023	FY 2023/24	FY 2024/25	FY 2025/26	FY 2026/27	FY 2027/28	Project Total
100 - Memorial Park	-	-	-	80,000	-	-	-	80,000
232 - Night Ridge Park	-	-	-	185,000	-	-	-	185,000
100 - Wesley Park	-	-	-	-	185,000	-	-	185,000
100 - Breen Park	-	-	-	-	-	185,000	-	185,000
232 - Ruhkala Park	-	-	-	-	-	185,000	-	185,000
100 - Mansion Oaks Park	-	-	-	-	-	-	180,000	180,000
100 - Contingency 15%	-	-	-	12,000	27,800	27,800	27,000	94,600
232 - Contingency 15%	-	-	-	27,800	-	27,800	-	55,600
Total	\$ -	\$ -	\$ -	\$ 304,800	\$ 212,800	\$ 425,600	\$ 207,000	\$ 1,150,200

Schedule by Funding Source	Actual Thru FY 2021/22	FY 2022/23 As of 2/2023	FY 2023/24	FY 2024/25	FY 2025/26	FY 2026/27	FY 2027/28	Total
100 - General Fund	-	-	-	92,000	212,800	212,800	207,000	724,600
232 - CFD #5	-	-	-	212,800	-	212,800	-	425,600
	-	-	-	-	-	-	-	-
	-	-	-	-	-	-	-	-
Total	\$ -	\$ -	\$ -	\$ 304,800	\$ 212,800	\$ 425,600	\$ 207,000	\$ 1,150,200

 Est. Start Date
 07/01/23
 Actual thru FY 2021/22
 \$

 Est. Completion Date
 06/30/28
 FY 2022/23 Budget as of 2/2023
 \$

 Project Manager
 Shawn Darling
 FY 2024 - FY 2028 Projected Funding
 \$ 1,150,200

Parks and Recreation Department Estimated Total Project Cost \$ 1,150,200

Sunset Whitney Recreation Area Improvements





Project Name Project #

Sunset Whitney Recreation Area Improvements

Multi

Location

Sunset Whitney Recreation Area

Description / Justification

Design and construct various improvements at SWRA and clean up surrounding area. The project is identified in the strategic plan to maintain and enhance Rocklin's physical environment and to continually develop and enhance the area for public use.

Schedule by Cost Element	Actual Thru FY 2021/22	FY 2022/23 As of 2/2023	FY 2023/24	FY 2024/25	FY 2025/26	FY 2026/27	FY 2027/28	Total
Land / ROW	-	-	-	-	-	-	-	-
Planning / Design	-	10,000	-	-	-	-	-	10,000
Construction	-	580,000	1,000,000	-	-	-	-	1,580,000
Misc.	-	75,000	-	-	-	-	-	75,000
Contingency 15%	-	99,800	-	•	-	•	-	99,800
Total	\$ -	\$ 764,800	\$ 1,000,000	\$ -	\$ -	\$ -	\$ -	\$ 1,764,800

Schedule by Funding Source	Actual Thru FY 2021/22	FY 2022/23 As of 2/2023	FY 2023/24	FY 2024/25	FY 2025/26	FY 2026/27	FY 2027/28	Total
100 - General Fund	-	764,800	1,000,000	-	-	-	-	1,764,800
	-	-	-	-	-	-	-	-
	-	-	-	-	-	-	-	-
	-	-	-	-	-	-	-	-
	-	-	-	-	-	-	-	-
Total	\$ -	\$ 764,800	\$ 1,000,000	\$ -	\$ -	\$ -	\$ -	\$ 1,764,800

Est. Start Date TBD Actual thru FY 2021/22 \$ Est. Completion Date TBD FY 2022/23 Budget as of 2/2023 \$ 764,800
Project Manager Shawn Darling FY 2024 - FY 2028 Projected Funding \$ 1,000,000

Parks and Recreation Department Estimated Total Project Cost \$ 1,764,800

Sunset Whitney Recreation Area Restrooms





Project Name Project #

Sunset Whitney Recreation Area Restrooms

21010

Location

Sunset Whitney Recreation Area

Description / Justification

Purchase and install one prefabricated code compliant permanent restroom facility at Sunset Whitney Recreation Area.

Schedule by Cost Element	Actual Thru FY 2021/22	FY 2022/23 As of 2/2023	FY 2023/24	FY 2024/25	FY 2025/26	FY 2026/27	FY 2027/28	Total
Land / ROW	-	-	-	-	-	-	-	-
Planning / Design	-	-	-	-	-	-	-	-
Construction	-	200,000	-	-	-	-	-	200,000
Misc.	-	-	-	-	-	-	-	-
Contingency 15%	-	30,000	-	-	-	-	-	30,000
Total	\$ -	\$ 230,000	\$ -	\$ -	\$ -	\$ -	\$ -	\$ 230,000

Schedule by Funding Source	Actual Thru FY 2021/22	FY 2022/23 As of 2/2023	FY 2023/24	FY 2024/25	FY 2025/26	FY 2026/27	FY 2027/28	Total
100 - General Fund	-	230,000	-	-	-	-	-	230,000
	-	-	-	-	-	-	-	-
	-	-	-	-	-	-	-	-
	-	-	-	-	-	-	-	-
	-	•	-	-	-	-	-	-
Total	\$ -	\$ 230,000	\$ -	\$ -	\$ -	\$ -	\$ -	\$ 230,000

Est. Start Date TBD Actual thru FY 2021/22 \$ Est. Completion Date TBD FY 2022/23 Budget as of 2/2023 \$ 230,000
Project Manager Shawn Darling FY 2024 - FY 2028 Projected Funding \$ -

Parks and Recreation Department Estimated Total Project Cost \$ 230,000

This page is intentionally left blank.



Capital Improvement Plan

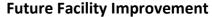
Future Improvement Projects



Future Facility Improvement

City Hall HVAC Refurbishment







Project Name Project #

City Hall HVAC Refurbishment

TBD

Location

City Hall - 3970 Rocklin Road

Description / Justification

The repair of the HVAC ducting and controls in the City Hall building was recognized as a necessary project and included in the recent City Hall Refurbishment Project as a bid alternate, unfortunately the funding was not available to complete the work. The HVAC ducting and controls in City Hall are old and because the building has had so many interior renovations over the years the system does not balance. One office space can be extremely cold while another office space on the opposite side of the building on the same floor can be extremely hot. Many staff members use space heaters in the winter which uses excessive electricity and has tripped the breaker in the past

Schedule by Cost Element	Actual Thru FY 2021/22	FY 2022/23 As of 2/2023	FY 2023/24	FY 2024/25	FY 2025/26	FY 2026/27	FY 2027/28	Total
Land / ROW	-	-	-	-	-	-	-	-
Planning / Design	-	-	-	-	-	-	-	-
Construction	-	-	-	-	-	-	-	300,000
Misc.	-	-	-	-	-	-	-	-
Contingency 15%	-	-	-	•	-	-	-	-
Total	\$ -	\$ -	\$ -	\$ -	\$ -	\$ -	\$ -	\$ 300,000

Schedule by Funding Source	Actual Thru FY 2021/22	FY 2022/23 As of 2/2023	FY 2023/24	FY 2024/25	FY 2025/26	FY 2026/27	FY 2027/28	Total
Unfunded	-	-	-	-	-	-	-	300,000
	-	-	-	-	-	-	-	-
	-	-	-	-	-	-	-	-
	-	-	-	-	-	-	-	-
	-	-	-	-	-	-	-	-
Total	\$ -	\$ -	\$ -	\$ -	\$ -	\$ -	\$ -	\$ 300,000

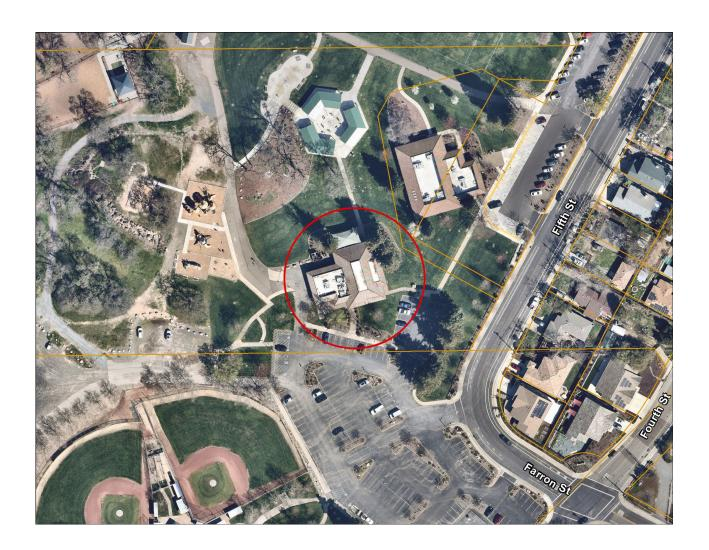
Est. Start Date TBD Actual thru FY 2021/22 \$ Est. Completion Date TBD FY 2022/23 Budget as of 2/2023 \$ Project Manager Matt McClure FY 2024 - FY 2028 Projected Funding \$ -

Public Services Department

Estimated Total Project Cost \$ 300,000

Future Facility Improvement

Community Center Renovation





Project Name Project #

Community Center Renovation

TBD

Location

Community Center - 5480 5th Street

Description / Justification

Remodel existing Community Center. Repair facility and provide necessary ADA and rental upgrades. Increased programming and rentals will generate revenue to cover cost of renovation, per Park and Recreation consultant findings.

Schedule by Cost Element	Actual Thru FY 2021/22	FY 2022/23 As of 2/2023	FY 2023/24	FY 2024/25	FY 2025/26	FY 2026/27	FY 2027/28	Total
Land / ROW	-	-	-	-	-	-	-	-
Planning / Design	-	-	-	-	-	-	-	50,000
Construction	-	-	-	-	-	-	-	850,000
Misc.	-	-	-	-	-	-	-	-
Contingency 15%	-	-	-	•	-	-	-	135,000
Total	\$ -	\$ -	\$ -	\$ -	\$ -	\$ -	\$ -	\$ 1,035,000

Schedule by Funding Source	Actual Thru FY 2021/22	FY 2022/23 As of 2/2023	FY 2023/24	FY 2024/25	FY 2025/26	FY 2026/27	FY 2027/28	Total
Unfunded	-	-	-	-	-	-	-	1,035,000
	-	-	-	-	-	-	-	-
	-	-	-	-	-	-	-	-
	-	-	-	-	-	-	-	-
	-	-	-	•	-	•	-	-
Total	\$ -	\$ -	\$ -	\$ -	\$ -	\$ -	\$ -	\$ 1,035,000

Est. Start Date TBD Actual thru FY 2021/22 \$
Est. Completion Date TBD FY 2022/23 Budget as of 2/2023 \$

Project Manager Matt McClure FY 2024 - FY 2028 Projected Funding \$

Public Services Department Estimated Total Project Cost \$ 1,035,000

Future Roadway Improvement

Farron Street Railroad Crossing Pedestrian Improvement





Future Roadway Improvement

Project Name Project #

Farron Street Railroad Crossing Pedestrian Improvement

TBD

Location

Farron Street Railroad Crossing

Description / Justification

Improve pedestrian access by installing concrete panels along the railroad tracks to provide a path of travel around the crossing arms. The ADA transition plan was completed in 2019, and identified this barrier. This project is a direct opportunity to improve pedestrian mobility, especially for those with disabilities. Redevelopment of the old Kmart will increase pedestrian volumes to and from Johnson Springview Park, and Farron Street's railroad crossing is a direct barrier, on both sides of the street.

Schedule by Cost Element	Actual Thru FY 2021/22	FY 2022/23 As of 2/2023	FY 2023/24	FY 2024/25	FY 2025/26	FY 2026/27	FY 2027/28	Total
Land / ROW	-	-	-	-	-	-	1	-
Planning / Design	-	-	-	-	-	-	-	49,500
Construction	-	-	-	-	-	-	-	300,000
Misc.	-	-	-	-	-	-	-	-
Contingency 15%	-	-	-	-	-	-	-	45,000
Total	\$ -	\$ -	\$ -	\$ -	\$ -	\$ -	\$ -	\$ 394,500

Schedule by Funding Source	Actual Thru FY 2021/22	FY 2022/23 As of 2/2023	FY 2023/24	FY 2024/25	FY 2025/26	FY 2026/27	FY 2027/28	Total
Unfunded	-	-	-	-	-	-	-	394,500
	-	-	-	-	-	-	-	-
	-	-	-	-	-	-	-	-
	-	-	-	-	-	-	-	-
	-	-	-	-	-	-	-	-
Total	\$ -	\$ -	\$ -	\$ -	\$ -	\$ -	\$ -	\$ 394,500

Est. Start Date TBD Actual thru FY 2021/22 \$

Est. Completion Date TBD FY 2022/23 Budget as of 2/2023 \$

Project Manager Rick Lawrence FY 2024 - FY 2028 Projected Funding \$

Public Services Department Estimated Total Project Cost \$ 394,500

Johnson Springview Community Park Parking Lot





Project Name Project #

Johnson Springview Community Park Parking Lot

TBD

Location

Johnson Springview Community Park

Description / Justification

Additional parking is required to accommodate the increase in park attendance due to special events, sports activities, and the splash pad. Paving the vacant area adjacent to the volleyball and basketball courts will help alleviate parking congestion.

Schedule by Cost Element	Actual Thru FY 2021/22	FY 2022/23 As of 2/2023	FY 2023/24	FY 2024/25	FY 2025/26	FY 2026/27	FY 2027/28	Total
Land / ROW	-	-	-	-	-	-	-	•
Planning / Design	-	-	-	-	-	-	-	-
Construction	-	-	-	-	-	-	-	300,000
Misc.	-	-	-	-	-	-	-	-
Contingency 15%	-	-	-	•	-	-	-	45,000
Total	\$ -	\$ -	\$ -	\$ -	\$ -	\$ -	\$ -	\$ 345,000

Schedule by Funding Source	Actual Thru FY 2021/22	FY 2022/23 As of 2/2023	FY 2023/24	FY 2024/25	FY 2025/26	FY 2026/27	FY 2027/28	Total
Unfunded	-	-	-	-	-	-	-	345,000
	-	-	-	-	-	-	-	-
	-	-	-	-	-	-	-	-
	-	-	-	-	-	-	-	-
	-	-	-	-	-	-	-	-
Total	\$ -	\$ -	\$ -	\$ -	\$ -	\$ -	\$ -	\$ 345,000

Est. Start Date TBD Actual thru FY 2021/22 \$
Est. Completion Date TBD FY 2022/23 Budget as of 2/2023 \$

Project Manager Shawn Darling FY 2024 - FY 2028 Projected Funding \$

Parks and Recreation Department Estimated Total Project Cost \$ 345,000

Kathy Lund Community Park Parking Lot





Project Name Project #

Kathy Lund Community Park Parking Lot

TBD

Location

Kathy Lund Community Park

Description / Justification

Additional parking is required to accommodate the increase in park attendance due to special events, sports activities, and the splash pad. Extending the existing parking lot will add approximately 65 parking spaces adjacent to the splash pad and church to help alleviate parking congestion.

Schedule by Cost Element	Actual Thru FY 2021/22	FY 2022/23 As of 2/2023	FY 2023/24	FY 2024/25	FY 2025/26	FY 2026/27	FY 2027/28	Total
Land / ROW	-	-	-	-	-	-	-	•
Planning / Design	-	-	-	-	-	-	-	-
Construction	-	-	-	-	-	-	-	300,000
Misc.	-	-	-	-	-	-	-	-
Contingency 15%	-	-	-	•	-	-	-	45,000
Total	\$ -	\$ -	\$ -	\$ -	\$ -	\$ -	\$ -	\$ 345,000

Schedule by Funding Source	Actual Thru FY 2021/22	FY 2022/23 As of 2/2023	FY 2023/24	FY 2024/25	FY 2025/26	FY 2026/27	FY 2027/28	Total
Unfunded	-	-	-	-	-	-	-	345,000
	-	-	-	-	-	-	-	-
	-	-	-	-	-	-	-	-
	-	-	-	-	-	-	-	-
	-	-	-	-	-	-	-	-
Total	\$ -	\$ -	\$ -	\$ -	\$ -	\$ -	\$ -	\$ 345,000

Est. Start Date TBD Actual thru FY 2021/22 \$
Est. Completion Date TBD FY 2022/23 Budget as of 2/2023 \$

Project Manager Shawn Darling FY 2024 - FY 2028 Projected Funding \$

Parks and Recreation Department Estimated Total Project Cost \$ 345,000

Kathy Lund Community Park Picnic Pavilion





Project Name Project #

Kathy Lund Community Park Picnic Pavilion

TBD

Location

Kathy Lund Community Park

Description / Justification

Purchase and install one prefabricated Picnic Pavilion Structure at Kathy Lund Park. Provide structure similar to Johnson Springview Park to expand current rental operations at the park. The facility would replace existing small shade structures and allow the City to program and rent out the space. Revenue generated from future rentals to offset initial cost of purchase and install over the life of the structure. Provide residents with new amenity and future enjoyment of playground and splash pad areas.

Schedule by Cost Element	Actual Thru FY 2021/22	FY 2022/23 As of 2/2023	FY 2023/24	FY 2024/25	FY 2025/26	FY 2026/27	FY 2027/28	Total
Land / ROW	-	-	-	-	-	-	-	-
Planning / Design	-	-	-	-	-	-	-	25,000
Construction	-	-	-	-	-	-	-	200,000
Misc.	-	-	-	-	-	-	-	25,000
Contingency 15%	-	-	-	•	-	-	-	37,500
Total	\$ -	\$ -	\$ -	\$ -	\$ -	\$ -	\$ -	\$ 287,500

Schedule by Funding Source	Actual Thru FY 2021/22	FY 2022/23 As of 2/2023	FY 2023/24	FY 2024/25	FY 2025/26	FY 2026/27	FY 2027/28	Total
Unfunded	-	-	-	-	-	-	-	287,500
	-	-	-	-	-	-	-	-
	-	-	-	-	-	-	-	-
	-	-	-	-	-	-	-	-
	-	-	-	-	-	-	-	•
Total	\$ -	\$ -	\$ -	\$ -	\$ -	\$ -	\$ -	\$ 287,500

Est. Start Date TBD Actual thru FY 2021/22 \$ Est. Completion Date TBD FY 2022/23 Budget as of 2/2023 \$ Project Manager Jeff Scanlon FY 2024 - FY 2028 Projected Funding \$ -

Parks and Recreation Department

Estimated Total Project Cost \$ 287,500

Future Roadway Improvement

Pacific Street – Curb, Gutter, and Sidewalk

(Americana Way to Delmar Avenue)





Project Name Project #

Pacific Street - Curb, Gutter, and Sidewalk (Americana Way to Delmar Ave.) TBD

Location

North side of Pacific Street from Americana Way to Delmar Avenue

Description / Justification

Requested pedestrian enhancement to construct curb, gutter, and sidewalk.

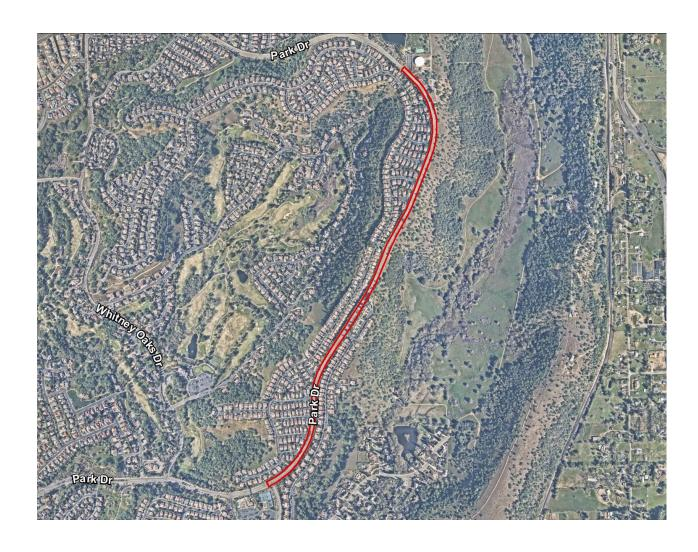
Schedule by Cost Element	Actual Thru FY 2021/22	FY 2022/23 As of 2/2023	FY 2023/24	FY 2024/25	FY 2025/26	FY 2026/27	FY 2027/28	Total
Land / ROW	-	-	-	-	-	-	-	-
Planning / Design	-	-	-	-	-	-	-	45,000
Construction	-	-	-	-	-	-	-	450,000
Misc.	-	-	-	-	-	-	-	-
Contingency 15%	-	-	-	•	-	-	-	67,500
Total	\$ -	\$ -	\$ -	\$ -	\$ -	\$ -	\$ -	\$ 562,500

Schedule by Funding Source	Actual Thru FY 2021/22	FY 2022/23 As of 2/2023	FY 2023/24	FY 2024/25	FY 2025/26	FY 2026/27	FY 2027/28	Total
Unfunded	-	-	-	-	-	-	-	562,500
	-	-	-	-	-	-	-	-
	-	-	-	-	-	-	-	-
	-	-	-	-	-	-	-	-
	-	-	-	•	-	•	-	-
Total	\$ -	\$ -	\$ -	\$ -	\$ -	\$ -	\$ -	\$ 562,500

Est. Start Date TBD Actual thru FY 2021/22 \$ Est. Completion Date TBD FY 2022/23 Budget as of 2/2023 \$
Desired Management To Be Assigned.

Project Manager To Be Assigned FY 2024 - FY 2028 Projected Funding \$
Community Development Department Estimated Total Project Cost \$ 562,500

Park Drive Resurface and Restripe





Project Name Project #

Park Drive Resurface and Restripe

TBD

Location

Park Drive from Crest Drive to Whitney Oaks Drive

Description / Justification

Design and create a pedestrian corridor on Park Drive to enhance and encourage pedestrian activities along Park Drive.

Schedule by Cost Element	Actual Thru FY 2021/22	FY 2022/23 As of 2/2023	FY 2023/24	FY 2024/25	FY 2025/26	FY 2026/27	FY 2027/28	Total
Land / ROW	-	-	-	-	-	-	-	
Planning / Design	-	-	-	-	-	-	-	-
Construction	-	-	-	-	-	-	-	2,000,000
Misc.	-	-	-	-	-	-	-	-
Contingency 15%	-	-	-	-	-	-	-	-
Total	\$ -	\$ -	\$ -	\$ -	\$ -	\$ -	\$ -	\$ 2,000,000

Schedule by Funding Source	Actual Thru FY 2021/22	FY 2022/23 As of 2/2023	FY 2023/24	FY 2024/25	FY 2025/26	FY 2026/27	FY 2027/28	Total
Unfunded	-	-	-	-	-	-	-	2,000,000
	-	-	-	-	-	-	-	-
	-	-	-	-	-	-	-	-
	-	-	-	-	-	-	-	-
	-	-	-	-	-	-	-	-
Total	\$ -	\$ -	\$ -	\$ -	\$ -	\$ -	\$ -	\$ 2,000,000

Est. Start Date TBD Actual thru FY 2021/22 \$
Est. Completion Date TBD FY 2022/23 Budget as of 2/2023 \$

Project Manager Justin Nartker FY 2024 - FY 2028 Projected Funding \$

Public Services Department Estimated Total Project Cost \$ 2,000,000

Future Facility Improvement

Public Safety Training Center





Future Facilities Improvement

Project Name Project #

Public Safety Training Center

TBD

Location

Corporation Yard - 4081 Alvis Court

Description / Justification

Neither the City nor the Fire Department has a dedicated public safety training facility. Fire training is currently conducted in small shipping containers in the rear of fire station #24, vacant parking lots, unoccupied buildings, and at training centers located in the cities of Roseville and Grass Valley. A public safety training center within the city will allow fire companies to remain local and continue to respond to emergencies as needed. The training center would also benefit the Rocklin Police Department as they train to conduct search operations, provide forcible entry training, canine training, and other law enforcement activities. Additionally, training on City property will reduce liabilities that are common when training on private property.

This project was previously known as "Fire Training Tower".

Schedule by Cost Element	Actual Thru FY 2021/22	FY 2022/23 As of 2/2023	FY 2023/24	FY 2024/25	FY 2025/26	FY 2026/27	FY 2027/28	Total
Land / ROW	-	-	-	-	-	-	-	-
Planning / Design	-	-	-	-	-	-	-	10,000
Construction	-	-	-	-	-	-	-	475,000
Misc.	-	-	-	-	-	-	-	100,000
Contingency 15%	-	•	-	•	-	-	-	86,300
Total	\$ -	\$ -	\$ -	\$ -	\$ -	\$ -	\$ -	\$ 671,300

Schedule by Funding Source	Actual Thru FY 2021/22	FY 2022/23 As of 2/2023	FY 2023/24	FY 2024/25	FY 2025/26	FY 2026/27	FY 2027/28	Total
Unfunded	-	-	-	-	-	-	-	671,300
	-	-	-	-	-	-	-	-
	-	-	-	-	-	-	-	-
	-	-	-	-	-	-	-	-
	-	-	-	-	-	-	-	-
Total	\$ -	\$ -	\$ -	\$ -	\$ -	\$ -	\$ -	\$ 671,300

Est. Start Date TBD Actual thru FY 2021/22 \$ Est. Completion Date TBD FY 2022/23 Budget as of 2/2023 \$ -

Project Manager Matt McClure FY 2024 - FY 2028 Projected Funding \$

Public Services Department

Quarry District Alley Work





Project Name Project #

Quarry District Alley Work

TBD

Location

Various alleyways within the Quarry District

Description / Justification

Dirt alleyways currently discharge stormwater directly into the drainage system. Paving the alleys will allow for the proper drainage through the system and will tie into the eradication of blight in the area.

Schedule by Cost Element	Actual Thru FY 2021/22	FY 2022/23 As of 2/2023	FY 2023/24	FY 2024/25	FY 2025/26	FY 2026/27	FY 2027/28	Total
Land / ROW	-	-	-	-	-	-	-	-
Planning / Design	-	-	-	-	-	-	-	200,000
Construction	-	-	-	-	-	-	-	675,000
Misc.	-	-	-	-	-	-	-	-
Contingency 15%	-	-	-	•	-	-	-	107,300
Total	\$ -	\$ -	\$ -	\$ -	\$ -	\$ -	\$ -	\$ 982,300

Schedule by Funding Source	Actual Thru FY 2021/22	FY 2022/23 As of 2/2023	FY 2023/24	FY 2024/25	FY 2025/26	FY 2026/27	FY 2027/28	Total
Unfunded	-	-	-	-	-	-	-	982,300
	-	-	-	-	-	-	-	-
	-	-	-	-	-	-	-	-
	-	-	-	-	-	-	-	-
	-	-	-	-	-	-	-	-
Total	\$ -	\$ -	\$ -	\$ -	\$ -	\$ -	\$ -	\$ 982,300

Est. Start Date TBD Actual thru FY 2021/22 \$
Est. Completion Date TBD FY 2022/23 Budget as of 2/2023 \$

Project Manager To Be Assigned FY 2024 - FY 2028 Projected Funding \$

Community Development Department Estimated Total Project Cost \$

982,300

Railroad Avenue North West Extension





Project Name Project #

Railroad Avenue North West Extension

TBD

Location

Railroad Avenue - City property adjacent to railroad tracks

Description / Justification

This project will provide a roadway connection and additional parking to support public transit and Quarry District development in the area. This land can only be used for parking and the construction of a roadway, per the purchase agreement with Union Pacific Railroad.

Schedule by Cost Element	Actual Thru FY 2021/22	FY 2022/23 As of 2/2023	FY 2023/24	FY 2024/25	FY 2025/26	FY 2026/27	FY 2027/28	Total
Land / ROW	-	-	-	-	-	-	-	-
Planning / Design	-	-	-	-	-	-	-	200,000
Construction	-	-	-	-	-	-	-	4,174,000
Misc.	-	-	-	-	-	-	-	-
Contingency 15%	-	-	-	•	-	-	-	626,000
Total	\$ -	\$ -	\$ -	\$ -	\$ -	\$ -	\$ -	\$ 5,000,000

Schedule by Funding Source	Actual Thru FY 2021/22	FY 2022/23 As of 2/2023	FY 2023/24	FY 2024/25	FY 2025/26	FY 2026/27	FY 2027/28	Total
Unfunded	-	-	-	-	-	-	-	5,000,000
	-	-	-	-	-	-	-	-
	-	-	-	-	-	-	-	-
	-	-	-	-	-	-	-	-
	-	-	-	-	-	-	-	-
Total	\$ -	\$ -	\$ -	\$ -	\$ -	\$ -	\$ -	\$ 5,000,000

Est. Start Date TBD Actual thru FY 2021/22 \$ Est. Completion Date TBD FY 2022/23 Budget as of 2/2023 \$ -

Project Manager To Be Assigned FY 2024 - FY 2028 Projected Funding \$

Community Development Department Estimated Total Project Cost \$ 5,000,000

Sunset Blvd. Sidewalk





Project Name Project #

Sunset Blvd. Sidewalk TBD

Location

Southerly side of Sunset Blvd.

Description / Justification

Construct sidewalk, curb, and gutter along Sunset Blvd. from Coronado Way, 600 feet toward South Whitney Blvd. The Developer is installing sidewalk, curb, and gutter along the development on Sunset Blvd., resulting in a gap left between their property line and Coronado Way. This project will fill in the gap between the existing sidewalk and the proposed development and create a continuous path.

Schedule by Cost Element	Actual Thru FY 2021/22	FY 2022/23 As of 2/2023	FY 2023/24	FY 2024/25	FY 2025/26	FY 2026/27	FY 2027/28	Total
Land / ROW	-	-	-	-	-	-	-	-
Planning / Design	-	-	-	-	-	-	-	20,000
Construction	-	-	-	-	-	-	-	93,600
Misc.	-	-	-	-	-	-	-	-
Contingency 15%	-	-	-	-	-	-	-	17,000
Total	\$ -	\$ -	\$ -	\$ -	\$ -	\$ -	\$ -	\$ 130,600

Schedule by Funding Source	Actual Thru FY 2021/22	FY 2022/23 As of 2/2023	FY 2023/24	FY 2024/25	FY 2025/26	FY 2026/27	FY 2027/28	Total
Unfunded	-	-	-	-	-	-	-	130,600
	-	-	-	-	-	-	-	-
	-	-	-	-	-	-	-	-
	-	-	-	-	-	-	-	-
	-	-	-	-	-	-	-	-
Total	\$ -	\$ -	\$ -	\$ -	\$ -	\$ -	\$ -	\$ 130,600

Est. Start Date TBD Actual thru FY 2021/22 \$
Est. Completion Date TBD FY 2022/23 Budget as of 2/2023 \$

Project Manager Rick Lawrence FY 2024 - FY 2028 Projected Funding \$

Public Services Department Estimated Total Project Cost \$ 130,600

Future Parks and Trails Improvement

Sunset Park Trail Phase A





Future Parks and Trails Improvement

Project Name Project #

Sunset Park Trail Phase A TBD

Location

Sunset Park Trail Phase A

Description / Justification

A shared use path and use of existing utility easement would be part of the larger Sunset Park Trail system which is presented in three phases. Phase A would begin at the Stanford Ranch Road utility easement and travel west terminating at Farrier Road. This project is part of the Strategic Plan of maintaining and enhancing Rocklin's physical environment and one of the top priorities identified by the Trails Strategy & Action Plan as well as the Parks & Recreation Commission. Funding may be offset by possible South Placer Municipal Utility District.

Schedule by Cost Element	Actual Thru FY 2021/22	FY 2022/23 As of 2/2023	FY 2023/24	FY 2024/25	FY 2025/26	FY 2026/27	FY 2027/28	Total
Land / ROW	-	-	-	-	-	-	-	-
Planning / Design	-	-	-	-	-	-	-	25,000
Construction	-	-	-	-	-	-	-	250,000
Misc.	-	-	-	-	-	-	-	-
Contingency 15%	-	-	-	-	-	-	-	41,300
Total	\$ -	\$ -	\$ -	\$ -	\$ -	\$ -	\$ -	\$ 316,300


Schedule by Funding Source	Actual Thru FY 2021/22	FY 2022/23 As of 2/2023	FY 2023/24	FY 2024/25	FY 2025/26	FY 2026/27	FY 2027/28	Total
Unfunded	-	-	-	-	-	-	-	316,300
	-	-	-	-	-	-	-	-
	-	-	-	-	-	-	-	-
	-	-	-	-	-	-	-	-
	-	-	-	-	-	-	-	-
Total	\$ -	\$ -	\$ -	\$ -	\$ -	\$ -	\$ -	\$ 316,300

Est. Start Date TBD Actual thru FY 2021/22 \$ Est. Completion Date TBD FY 2022/23 Budget as of 2/2023 \$ -

Project Manager Shawn Darling FY 2024 - FY 2028 Projected Funding \$

Parks and Recreation Department

Whitney Ranch Pkwy and University Avenue Roundabout





Project Name Project #

Whitney Ranch Pkwy and University Avenue Roundabout

TBD

Location

Intersection of Whitney Ranch Pkwy and University Avenue

Description / Justification

This project consists of the removal of a stop controlled intersection and replacing it with a multi-lane roundabout. This will reduce green house emissions while improving peak hour traffic flow.

Schedule by Cost Element	Actual Thru FY 2021/22	FY 2022/23 As of 2/2023	FY 2023/24	FY 2024/25	FY 2025/26	FY 2026/27	FY 2027/28	Total
Land / ROW	-	-	-	-	-	-	-	
Planning / Design	-	-	-	-	-	-	-	-
Construction	-	-	-	-	-	-	-	5,000,000
Misc.	-	-	-	-	-	-	-	-
Contingency 15%	-	-	-	-	-	-	-	-
Total	\$ -	\$ -	\$ -	\$ -	\$ -	\$ -	\$ -	\$ 5,000,000

Schedule by Funding Source	Actual Thru FY 2021/22	FY 2022/23 As of 2/2023	FY 2023/24	FY 2024/25	FY 2025/26	FY 2026/27	FY 2027/28	Total
Unfunded	-	-	-	-	-	-	-	5,000,000
306 - Whitney Ranch	-	-	-	-	-	-	-	-
	-	-	-	-	-	-	-	-
	-	-	-	-	-	-	-	-
	-	-	-	-	-	-	-	-
Total	\$ -	\$ -	\$ -	\$ -	\$ -	\$ -	\$ -	\$ 5,000,000

Est. Start Date TBD Actual thru FY 2021/22 \$
Est. Completion Date TBD FY 2022/23 Budget as of 2/2023 \$

Project Manager To Be Assigned FY 2024 - FY 2028 Projected Funding \$

Community Development Department Estimated Total Project Cost \$ 5,000,000

This page is intentionally left blank.



Capital Improvement Plan

Equipment



Equipment

Summary by Funding Source

Schedule by Funding Source	Actual Thru FY 2021/22	FY 2022/23 As of 2/2023	FY 2023/24	FY 2024/25	FY 2025/26	FY 2026/27	FY 2027/28	Total
100 - General Fund	-	275,000	275,000	-	-	-	-	550,000
	-	-	-	-	-	-	-	-
	-	-	-	-	-	-	-	-
	-	-	-	-	-	-	-	-
	=	=	-	-	-	-	-	-
Total	\$ -	\$ 275,000	\$ 275,000	\$ -	\$ -	\$ -	\$ -	\$ 550,000





Fleet Asset or Equipment Type	Department Requesting or Assigned To
Fire Station Alerting	Fire

Justification

The current alerting system does not meet the current or projected needs of the Fire Department. Several failures have occurred leading to fire personnel being alerted late or in some cases not at all. Replacing the current system will enhance dispatching of firefighters, reduce turnout and response times, and provide sustainable technology that is supportive of a regional communications center.

Purpose and Use	Cost Br	eakdown	
✓ New Equipment or Fleet Request	Quantity 3	Per Unit Cost	Total Cost
☐ Fleet Replacement	Purchase Price	183,333	550,000
	Lease Price - Per Year	-	-
Replace Obsolete or Outdated Equipment	Up-Fit / Equipment	-	-
✓ Reduce Staff Time / Increase Efficiency	Misc.	-	-
☐ Expand Service or New Operation	Less Discount	-	-
☐ Meet Regulations / Safety Standards	Less Trade In	-	-
inieet nequireu negulations / Salety Standards	Total	\$ 183,300	\$ 550,000

Funding Source	FY 2022/23	FY 2023/24				Total
100 - General Fund	275,000	275,000	-	-	-	550,000
	-	1	-	-	-	-
	-	-	-	-	-	-
	-	-	-	-	-	-
	-	-	-	-	-	-
Total	\$ 275,000	\$ 275,000	\$ -	\$ -	\$ -	\$ 550,000

Unit #	Asset Replacing - Make/Model	Mileage	Year	Disposition Method

This page is intentionally left blank.



City of Rocklin Capital Improvement Plan

Appendices



This page is intentionally left blank.



ACRONYMS

ADA Americans with Disabilities Act

CDBG Community Development Block Grant (Federal Grant)

CEQA California Environmental Quality Act

CFD Community Facilities District

CIP Capital Improvement Plan or Capital Improvement Project

CMAQ Congestion Mitigation and Air Quality (Federal Grant)

DOC Department Operation Center
EOC Emergency Operations Center

FEMA Federal Emergency Management Agency

FY Fiscal Year

GAAP Generally Accepted Accounting Principles
GASB Governmental Accounting Standards Board

GF General Fund

GFOA Government Finance Officers Association

GIS Geographic Information Systems
HUD Housing and Urban Development

L&L Landscaping and Lighting

LCTOP Low Carbon Transit Operations Program

LED Light-Emitting Diode

LLAD Landscape and Lighting Assessment District

LOS Level of Service

NEPA National Environmental Policy ActO & M Operations and MaintenanceOES Office of Emergency Services

PMP Pavement Management Program
PPE Personal Protective Equipment

RFP Request for Proposal

RFQ Request for Qualifications

RMRA Road Maintenance and Rehabilitation Account

ROW Right-of-Way

RSTP Regional Surface Transportation Program (Federal Grant)
RTIP Regional Transportation Improvement Program (State Grant)

STP Surface Transportation Program

Senate Bill 1: The Road Repair and Accountability Act of 2017

SPRTA South Placer Regional Transportation Authority

SWRA Sunset Whitney Recreation Area
TDA Transportation Development Act

This page is intentionally left blank.



Account Number

Numeric identification of the account. The City's account number structure is comprised of three fields of characters. The first field is three characters wide and identifies the various unique funds within the accounting system. The next field contains three characters and identifies the division within the City. The final field contains four characters and identifies the object code of the account number. The same object code may be used in many divisions. The combination of the three fields provides for a unique number for the transaction.

Accrual Basis

A basis of accounting in which transactions are recognized at the time they are incurred, as opposed to when cash is received or spent.

Americans with Disabilities Act of 1990 (ADA)

A federal law providing for a wide range of protection to individuals with disabilities ranging from prohibitions against discrimination in employment to specific requirements for modifications of public facilities and transportation systems.

Appropriation

An authorization granted by the City Council to make expenditures and to incur obligations for specific purposes.

Assessment District

A separate local government agency formed to provide specific services. Property owners within the assessment district boundary pay the district in proportion to the benefits or services they receive.

Bond

A municipal bond is a written promise from a local government to repay a sum of money on a specific date at a specified interest rate. Bonds are most frequently used to finance capital improvement projects such as buildings, streets and bridges.

Budget

An annual financial plan consisting of proposed and approved expenditures for specified purposes and the proposed means for financing them.

Budget Amendments

The Council has the sole responsibility for adopting the City's budget, and may amend or supplement the budget at any time after adoption by majority vote. The City Manager has the authority to approve line item budgetary transfers between expenditure objects of the budget as long as it is in the same fund and within the same division.

Capital Assets

Capital assets include land, improvements to land, buildings, building improvements, vehicles, equipment, and infrastructure with an initial, individual cost of \$10,000 (\$5,000 if grant funded) or more, \$100,000 for infrastructure and an estimated life in excess of one year.

Capital Improvement Plan (CIP)

A plan used to determine the capital improvement priorities, provide for the budget of current year projects, and provide for the forecasting and anticipation of future year expenditures.

Capital Project

Major construction, acquisition, or renovation activities that add value to a government's physical assets or significantly increases the useful life.

Community Facilities District (CFD)

The Mello-Roos Act (1982) allows any county, city, special district, school district, or joint powers authority to establish a CFD that allows for financing of public improvements (e.g., sewers, streets) and services. To establish a CFD, voters within the district must approve its creation by two-thirds.

Contingency

An appropriation of funds to cover unforeseen events.

Construction Engineering

Engineering work during the construction process. This ensures that projects are constructed in accordance with design parameters and specifications.

Debt Service

The costs of paying the principal and interest on borrowed money according to a predetermined payment schedule.

Debt Service Funds

Debt service funds are used to account for the payment of principal and interest on City debt and debt related entities.

Design Engineering

The process of identifying project options, developing a project scope, conducting feasibility analyses, and creating plans, specifications, and estimates for a capital improvement.

Depreciation

The process of allocating the cost of a capital asset to the periods during which the asset is used.

Detail Project Sheet

A summary page for a single project or program that details the project objective and proposed budget.

Development Impact Fee

Development impact fees are charged against development to mitigate the impact of new development on existing facilities. Operating and maintenance costs cannot be recovered through development impact fees.

Encumbrance

The commitment of appropriated funds to purchase goods or services. An encumbrance is not an expenditure. An encumbrance reserves funds to be expended.

Fiscal Year

The 12-month period for recording financial transactions specified by the City as beginning July 1st and ending June 30th.

Fund Balance

The total dollars remaining after current expenditures for operations and capital improvements are subtracted from the sum of the beginning fund balance and current resources.

General Plan

The City's controlling policy document for the physical development of the City. Under state law all capital improvement projects must be consistent with the City's General Plan

Generally Accepted Accounting Principles (GAAP)

GAAP are the standard framework of guidelines for financial accounting as defined by the Governmental Accounting Standards Board (GASB) for state and local governments in the U.S.

Grant

Program revenues provided by external agencies, which support a specific purpose, and have a time limit for use. Grants may be classified as either operational or capital, depending on the grantor.

Infrastructure

The physical assets of the City, such as streets, roadways, public buildings and parks, and the support structures within a development.

Landscaping and Lighting (L & L) Act of 1972

The 1972 Act lets cities, counties, and special districts levy assessments for land purchase and construction, operation and maintenance of parks, landscaping, lighting, traffic signals, and graffiti abatement.

Ordinance

A formal legislative enactment by the governing board of a municipality. If it is not in conflict with any higher form of law, it has the full force and effect of law within the boundaries of the municipality to which it applies.

Prior Year

The fiscal year preceding the current year.

Project Costs

An estimate of the resources required to complete the capital project as described on the project detail sheet. Many of the project costs shown in the CIP are preliminary in nature since no significant engineering or environmental evaluation has been done which would allow for more specific estimates to be produced.

Projection

Estimate of future performance made by economists, corporate planners and credit and securities analysts, typically using historic trends and other assumed input.

Resolution

In general, expression of desire or intent. Legal order by a government entity.

Right-of-Way

A public designation for space needed to accommodate streets, public utilities and other public facilities.

Special District

A designated geographic area established to provide a specialized service (e.g., Landscape Maintenance District).

GUIDE TO FUNDS

The City uses funds to report on its financial position and the results of its operations. Fund accounting is designed to demonstrate legal compliance, and to aid financial management, by segregating transactions related to certain City functions or activities.

A fund is an accounting entity with a self-balancing set of accounts established to record the financial position and results of operations of a specific governmental activity.

The City maintains the following fund types:

Governmental Fund Types

General Fund

The primary operating fund of the City and accounts for all financial resources, except those required to be accounted for in another fund.

Special Revenue Funds

Account for the proceeds of specific revenue sources (other than special assessments, expendable trusts or capital projects) that are restricted by law or administrative action to expenditures for specified purposes.

Capital Project Funds

Account for financial resources segregated for the acquisition of major capital projects or facilities (other than those financed by proprietary fund types).

Debt Service Funds

Account for the accumulation of resources for and payment of, interest and principal on general long-term debt and related costs.

• Permanent Funds

Account for and report resources that are restricted to the extent that only earnings, and not principal, may be used for purposes that support City programs for the benefit of the City and its citizens.

Proprietary Fund Types

Internal Service Funds

Account for the financing of goods or services provided by one department or agency to other departments or agencies of the City or to other governmental units on a cost-reimbursement basis.

Fiduciary Fund Types

Agency Funds

Account for assets held by the City as trustee or agent for individuals, private organizations, other governmental units and/or other funds. These funds are custodial in nature and do not involve measurement of results of operations.

This page is intentionally left blank.



General Funds

100 - General Fund

The primary operating fund of the City. It is used to account for all activities except those legally or administratively required to be accounted for in other funds.

111 - General Fund Quarry Park Amphitheater Events

This is a general fund type fund that accounts for the special event activities hosted by the Parks and Recreation Department at the Quarry Park Amphitheater.

115 - General Fund Quarry Park Adventure Shortfall

This is a general fund type fund that accounts for a set aside for Quarry Park Adventures operating shortfalls, to be used as needed for deficits, up to the amount specified in the contract with the park operator.

120 - General Fund Streets Maintenance Reserve

This is a general fund type fund. These committed funds are set aside to be used for the maintenance of streets and roads.

122 - General Fund Economic Development

This is a general fund type fund that accounts for committed funds previously set aside to be used for economic development activities.

130 - Technology Fees

This fund accounts for fees collected to cover the cost of e-commerce and related technology systems.

151 - Retirees Health

This fund accounts for monies to fund the Retirees' Health premium payments and to fund the Retirees' Health Trust. Budget policy requires 5% of any annual General Fund unreserved surplus to be transferred to the Retirees' Health fund.

727 - Boroski Landfill Monitoring

This fund accounts for costs to monitor the Boroski Landfill.

737 - Americans with Disabilities Act (ADA)

The ADA is a civil rights law that prohibits discrimination against individuals with disabilities in all areas of public life, including all public and private places that are open to the general public. This fund accounts for monies used for services and improvements to facilities for individuals with disabilities.

Special Revenue Funds

201 - Motor Vehicle Fuel Tax (Gas Tax)

This fund accounts for monies received from the State of California under various State statutes. The allocations must be spent for street transportation related purposes.

205 - SB1 Road Maintenance and Rehab Allocation

This fund accounts for monies designated by the Road Repair and Accountability Act of 2017 (SB1) to be used for maintenance, rehabilitation and safety improvements of streets and highways.

210 - SB325 Sales Tax

This fund accounts for the remaining sales tax revenue collected in accordance with Senate Bill 325 (Local Transportation Fund) to be used for maintenance of streets.

211 - SB325 Transit Funds

This fund accounts for monies from the SB 325 (Local Transportation Fund) and State Transit Assistance funds for the transit needs of local government.

212 - Bicycle and Pedestrian

This fund accounts for SB 325 (Local Transportation Fund) amounts designated for Bicycle and Pedestrian transit needs of local government.

219 - LCTP

This fund accounts for monies from the state-funded Low Carbon Transportation Program to reduce greenhouse gas emissions and improve mobility.

221 - Recreation Facilities Contribution

This fund accounts for facilities construction and improvements.

230 - Lighting Maintenance District 1

This fund accounts for special assessment monies used for lighting of public areas.

231 - Community Facilities District 1

This fund accounts for special tax monies used for fire protection, fire suppression, and paramedic services.

232 - Community Facilities District 5

This fund accounts for special tax monies used for streets and parkway lights, streetscapes, open space and parks.

233 - Community Facilities District 6

This fund accounts for special tax monies used for operation and maintenance of open space and storm drainage facilities.

235 - Landscaping and Lighting Maintenance District 2

This fund accounts for special assessment monies used for landscaping and lighting of public areas.

236 - Park Development and Maintenance Tax

This fund accounts for special tax monies used for maintenance, development, repair and operation of parks.

240 - Streets Grants Fund

This fund accounts for various grants related to street capital projects.

242 - Asset Forfeiture (State)

This fund accounts for funds received by the Police Department from the State. 15% of these funds must be set aside to combat drug abuse and divert gang activity. Funds remaining after the 15% set aside are to be used to support law enforcement efforts.

243 – Asset Forfeiture (Federal)

This fund accounts for funds received by the Police Department from the Federal Government to share assets forfeited in cases worked on with joint efforts. Funds are to be used to support law enforcement efforts.

244 - Traffic Safety/PD Grants

This fund accounts for monies received for traffic safety programs and police grants.

248 - CASP Certification and Training

This fund accounts for SB 1186 monies collected for staff training for construction related state accessibility requirements.

251 - CDBG Housing Rehabilitation

This fund accounts for State Community Development Block Grant funds received for the City's housing rehabilitation program.

253 - CDBG 2000 (Oak Court)

This fund accounts for State Community Development Block Grant funds received for the City's down payment assistance program for purchasers of Oak Court residences.

254 - CDBG First Time Home Buyers

This fund accounts for State Community Development Block Grant funds received for the City's down payment assistance program for first time home buyers.

257 - CDBG Housing and Urban Development Entitlement

This fund accounts for funds received from Federal Community Development Block Grant entitlement grant awards to be used for Public Services, Housing and Capital, Planning and Administration of Grant.

258 - CDBG HUD Coronavirus

This fund accounts for funds received from the Federal Coronavirus Aid, Relief, and Economic Security Act (CARES Act) through the Dept. of Housing & Urban Development to be used to prevent, prepare for, and respond to COVID-19.

259 - DOF Treasury Coronavirus (New)

This fund accounts for funds received from the CARES Act through the Dept. of Finance to be used to prevent, prepare for, and respond to COVID-19.

266 - American Rescue Plan Act (ARPA)

This fund accounts for funds received through the Federal American Rescue Plan Act.

270 - Low- and Moderate-Income Housing Asset

This fund accounts for the administration and operation of the City's low- and moderate-income housing program of the former Rocklin Redevelopment Agency transferred to the City of Rocklin as the Housing Successor.

275 - Grant & Other Reimbursables

This fund accounts for reimbursable costs for grants or other reimbursement agreements.

736 - Supplemental Law Enforcement Grant

This fund accounts for state funds received to be used for public safety purposes.

Capital Project Funds

300 - Park Development Fees

This fund accounts for fees to be used for the development, installation, servicing, maintenance, repair and operation of parks and related recreation and facilities.

301 - Community Park Fees

This fund accounts for impact fees used for community parks and city-wide recreational facility construction and improvements to reduce the impacts caused by new development within the City.

302 - Traffic Circulation Impact Fees

This fund accounts for impact fees used to finance street construction and improvements to reduce the impacts caused by new development within the City.

304 - Capital Construction Tax

This fund accounts for taxes imposed on Development to be used for development of public facilities and acquisition of fire equipment and is the funding source to pay the debt payments in Fund 400 Capital Construction Debt Service.

305 - Oak Tree Mitigation Fees

This fund accounts for fees used to help mitigate the decline of oak woodlands due to urbanization.

306 - Whitney Ranch Trunk Sewer Project

This fund accounts for impact fees used to fund the Whitney Ranch Trunk Sewer Project.

307 - NW Rocklin Community Park Fees

This fund accounts for impact fees used to fund the North West Rocklin Community Park.

308 - Public Facilities Impact Fees

This fund accounts for impact fees used to fund expansion of public facilities to serve new development within the City.

311 - Rocklin Public Financing Authority

This fund accounts for debt funded capital construction projects.

325 - Whitney Ranch Interchange Fees

This fund accounts for impact fees used to develop the Whitney Ranch/Highway 65 Interchange.

Debt Service Fund

400 - Capital Construction Debt Service

This fund accounts for the principal and interest payments on capital construction debt such as Lease Revenue Bonds.

Permanent Funds

728 - Wetlands Maintenance

This fund accounts for an endowment from which the income will fund ongoing maintenance of wetlands on a single lot parcel in Stanford Ranch Phase III.

729 - Conservation Easement Endowment

This fund accounts for an endowment from which the income will fund initial preserve area maintenance and operations in Sunset Ranchos Phase I.

Internal Service Funds

500 - Fleet Management

An internal service fund used to account for the cost of maintenance of all City vehicles and a reserve to offset future replacement costs.

525 - Risk Management

An internal service fund to account for and finance the risk management functions for the City. This includes general liability, workers compensation, property damage, dental, vision, and other insurance expenditures and also holds reserves for Self-Insured Losses and Disaster Contingency.

Fiduciary Fund

739 - Public Arts Trust Fund

This fund accounts for donations and expenditures for public arts projects.

RESOLUTION NO. 2011-125

RESOLUTION OF THE CITY COUNCIL OF THE CITY OF ROCKLIN

AMENDING THE CITYWIDE TRAFFIC IMPACT FEE

BASED ON DECREASED CONSTRUCTION COST

AND REDUCED CAPITAL PROJECTS LIST

FOR ALL DEVELOPMENT WITHIN THE CITY OF ROCKLIN

AMENDING RESOLUTION NO. 2007-126

The City Council of the City of Rocklin does resolve as follows:

<u>Section 1</u>. The City Council of the City of Rocklin finds as follows:

- A. Consistent with the Rocklin General Plan, new development in the City of Rocklin will occur, generating additional traffic throughout the City and contributing to the degradation of traffic levels of service. Street improvements necessary to maintain acceptable levels of service are identified in the Circulation Element of the General Plan, along with various methods of financing these improvements. On of these methods is the traffic impact fee, authorized by Article IV of Chapter 3.16 of the Rocklin Municipal Code.
- B. Section 3.16.210 requires the City Council, on an annual basis to review the traffic impact fee to determine whether the fee amounts are reasonably related to the impacts of development and whether the described street improvements are still needed.
- C. To carry out this responsibility, the City Council caused the preparation of a study of roadway improvement needs, improvement costs, and a traffic impact fee determination. This study sets forth the relationship between new development, the needed street improvements, and the estimated costs of these improvements. The study, entitled "City of Rocklin Traffic Impact Fees and Capital Improvement Program" (the "Fee Report"), dated July 12, 2004, was prepared by staff and DKS Associates, and is on file with the City of Rocklin.
- D. The purpose of the traffic impact fee is to finance street improvements to reduce the impacts caused by new development within the City. Impact fees collected pursuant to this resolution shall be used to finance only the street improvements described or identified within the Fee Report.
- E. The citywide Traffic Impact Fee and Capital Improvement Program Report (the "Fee Report") was most recently updated by DKS Associates and City staff by report dated May 23, 2007, approved by Resolution No. 2007-126. This update amended the language of Section 6 of the Fee Report and replaced Tables 3, 4 and 5 of the Fee Report with update tables showing citywide needs for traffic related capital improvements.

- F. Resolution 2007-126 calls for the City Manager, on or about July of each year, to review the estimated cost of the described street improvements, the continued need for those improvements, and the reasonable relationship between such need and the impacts of the various types of development pending or anticipated and for which the fee is charged. If the relationship between the need and the impacts of the various types of development pending or anticipated still exists, the City Manager shall recommend to the City Council that the fees be automatically adjusted annually based on the Caltrans Price Index for Selected California Construction Items as published on the Caltrans website.
- G. The City Council finds that the traffic impact fees are for the acquisition of right-of-way and installation of improvements for which an account has been established and funds appropriated, and that the City has adopted a proposed improvement schedule, included in the Fee Report.
- H. The facts and evidence presented establish that there is a reasonable relationship between the need for the described street improvements and the impacts of development for which a fee is charged, and between the amount of the fee and the costs of the improvements for which it will be used, as these reasonable relationships are described in more detail in the Fee Report.
- Section 2. Tables 3, 4, and 5 of the Fee Report, as most recently updated in 2007, are replaced and superseded by the new Tables 3, 4, and 5 attached to this resolution as Exhibits A, B, and C. The Citywide Traffic Impact Fee shall be adjusted downward based on new cost estimates for the projects contained in the updated Tables 3, 4, and 5.

Section 3. The Traffic Impact Fee shall be adjusted in accordance with the following table:

Land Use	Current Fee – Resolution 2007-126	Recommended Fee 13.6% Reduction
Single Family Residential (1 to 8 units/acre)	\$4,368.00/DUE	\$3,774.00/DUE
Multi-Family Residential (Over 8 units/acre)	\$2,752.00/DUE	\$2,378.00/DUE
Retail/Commercial Centers	\$6.988.00/sq.ft	\$6.038/sq.ft.
Office	\$7.643.00/ sq.ft.	\$6.604.00/sq.ft.
Industrial	\$3.931.00/sq.ft.	\$3.396.00/sq.ft.

Section 4. The fee imposed by the Resolution shall become effective on August 1, 2011 and shall apply to all building permits.

Page 2 of Resolution No. 2011-125

PASSED AND ADOPTED this 26th day of July, 2011, by the following vote:

AYES:

Ruslin, Yuill, Hill, Storey, Magnuson

NOES:

None

ABSENT:

None

ABSTAIN:

None

George Magnuson, Mayor

ATTEST:

Barbara Ivanusich, City Clerk

Page 3 of Resolution No. 2011-125

EXHIBIT A

Table 3										
Update City of	d Draft 2025 Re Rocklin CIP U	Updated Draft 2025 Roadway Improvement Needs City of Rocklin CIP Update (July 2011)								
Project			r.		E	Funding Sources		Cost/LF.	Cost/LF. Reimb. Cost/l. F	Lenoth
Number	Street	From/To	Improvements	Estimated Total Cost	Other Sources	ĘŞ.	Traffic Impact Fees	(Project)	(Reimbursed)	ε
			THE PART OF THE PARTY OF THE PA		Amount	Source		ner lene	ther land	}
_	Whitney Ranch	Northbound SR 65 Ramp to east of Wildest Blvd	Construct 6-lane	3,083,809.00		Developers	\$ 495,485.00	and and	Per lanc	
	. Fund.	7117	Luauway		\$ 2,588,324,00			217.5	5	1350
7		East of Wideat Blvd. to Whitney Oaks Construct 4-lane Dr	Construct 4-lane	\$ 12,428,607.00		Developers	\$ 666,172.00			a la
-	T'en to recent for A ver	Т	, out of		\$ 11,762,435.00			\$ 244	£	12735
1	Ollivershy Ave.	West Ranchview Dr. (North of Wildcat	Cat toadway	\$ 7,037,817.00		Developers	\$ 793,761.00			
	Tillent D. 1.	DIVE,			\$ 6,244,056,00			\$ 220	- C	9000
t	Mest nanctiview Dr.	west rankingter University Ave, to wilder Bivd. Dr.	Construct 2-lane roadway	\$ 750,000.00 \$	750,000.00	Developers	in			
7	Wildred Died	The state of the s						\$ 452	**	930
		Limits	Constitute 4-tane residway	5,628,500.00	5 048 295 90	Developers	\$ 580,204.00			
9	West Oaks	rtion to	Construct 4-lane	\$ 3,436,900.00		Developer	A 115 DA	2 246 3	21	2682
	Boulevard		extension	\$/ 3						
-	Lone Tree	Sandhill Dr. to West Oaks Blyd	Widen to 4 lanes	\$ 1,081,532.00 \$	266,000,00	Developer	\$ 815 537 00	0 707 #	000	80/8
	Boulevard							900		\$
*	Sunset Boulevard	Surset Boulevard Northbound SR 65 Ramp to West Stanford Ranch Road	Widen to 6 lanes	\$ 898,540.00 \$	P		\$ 898,540,00		677	8
6		Stanford Ranch Road to Pacific Street	Wirlen to 6 lane	\$ 4 177 405 PA				\$ 243	\$ 243	1650
			including UPRR		1	A TO THE PROPERTY OF	3 4,177,406,00			
<u>e</u>	Pacific Street	Southwest of Sunset Boulevard to northeast of Sunset Boulevard	Widen to 6 lanes	\$ 238,316.00 \$			\$ 238,316.00	167	*	
p=14 p=4		Sierra Meadows Dr. to Loomis Town Limits	Widen to 4 lanes	\$ 5,251,927.00	52,684.00	Developers	\$ 5,199,243.00	765	387	8
								\$ 523	528	4826
		A.cy: TelloW = Project has been complete	91		7600					
					•	•	=	-	-	•

Table 3	•							The same of the sa		Control of the last of the las
Update City of	od Draft 2025 Ro Rocklin CIP Ug	Updated Draft 2025 Roadway Improvement Needs City of Rocklin CIP Update (July 2011)						4		
Project		I	Description of		E	Funding Sources		Cost/ L.F.	Reimb Cost/ F	Yough
Number		rom/10	Improvements	Estimated Total Cost	ner Sou	ST.	Traffic Impact Fees	(Project)	(Reimbursed)	1
					Amount	Source			1	3
7.		Loomis Town Limits to east of Sierra College Boulevard	Widen to 4 lanes	\$ 372,266.00	₩.		\$ 372,266.00	рет лапе	per lane	
3		West of Sierra College Boulevard to I. Widen to 6 80 Eastbound Ramps lanes(add 2	Widen to 6 lanes(add 2 lanes)	\$ 1,534,000,00 \$			\$ 1,534,000.00	\$ 745	3 145	1280
14	0.7	1-80 Westbound Ramps to west of Granite Drive	Widen to 6 lanes	\$ 236,875.00 \$			\$ 236,875.00	5 (86	\$ 185	4145
15		Anders W June 1 and Leading of Market	Collective Section Western	\$ 1,641,600.00 \$			\$ 1,641,600.00	\$ 237	782 8	500
91	Valley Vicw Parkway	Park Drive to 300' West of Sierra College Boulevard	Construct 4-lane roadway	\$ 9,575,210.00		Developers	\$ 583,063.00	88 874	\$ 311	2640
17		300 West of Sierra College Boulevard Construct 4-lane to Sierra College Boulevard roadway	Construct 4-lane roadway	\$ 624,822.00	\$ 8,992,147.00		\$ 42,872.00	\$ 532	60 60 60	4500
00	Sicrra College Boulevard	Nightwatch Dr. to Aguilar Trib.	Widen to 5 lanes (add 1 lanes)	\$ 2,483,850.00	\$ 581,950.00	SPRTA		8 521	7.1	800
61		Aguilar trib. to I-80	Widen to 6 lanes	\$ 4,967,700.00	\$ 2,483,850.00	SPRTA	\$ 1,776,975.00	\$ 222	*	9800
20		I-80 to south of Taylor Road	Widen to 6 lanes	\$ 3,565,550.00	\$ 3,190,725.00	Developer SPRTA Regional /		\$ 272	16	4560
21	A	Adjacent to Clover Valley	Widen to 4 lanes	\$ 8,648,670,00	\$ 8,648,670,00	Developer SPRTA / Regional		609	**	1750
		Key: Green = Proposed Project to be deleted	refered			neveloper		738	9	D298

Table 3 Update City of J	d Draft 2025 Ro Rocklin CIP Up	Table 3 Updated Draft 2025 Roadway Improvement Needs City of Rocklin CIP Update (July 2011)		35					
						12.	Funding Sources		
Number	Street	From/To	Description of	Estimate	Estimated Total Cost	Other Sources	ses	Traffic Impact Fees	ct Fees
			unprovenients			Amount	Source		
22	Dominguez Rd.	Granite Drive to Sierra College Boulevard	2-lane extension with bridge over I-	\$	11,920,000.00	7,000,000.00	RDA 3mil/Dev. 4mil	\$ 4,920,	4,920,000.00
			80						L'Éverne e man
23	Monument Springs	China Garden Rd to Greenbrae Rd extension	2-lane extension and 2-lane bridge	69	2,147,226.00	\$ 2,147,226.00	Developer	69	,
24	Greenbrae Road	Current terminus to Monument Springs Dr extension	2-lane extension	LA.	109,553.00	\$ 109,553.00	Developer	6 9	7
25	Aguilar Road	At Aguilar Tributary	Abandon roadway	643	25,000.00	\$ 25,000.00	Developer	64	
26	Civic Center Dr.	Civic Center Dr. Pacific st. to Rocklin Rd.(Excluding Winding Ln)	Construct 2-lane roadway incl RW cost	×	2,472,163.00	The state of the s		\$ 2,472,163.00	163.00
27	Ruhkala Rd.Extension	Winding Ln to Civic Center Dr.	Construct 2-lane roadway incl RW cost	6-9	733,915.00	\$ 733,915.00	RDA	69	l I
28	Midas Ave.	Pacific St. to Third St.	Construct 2-lane grade separation of UPRR tracks incl RW	643	5,650,000.00	\$ 4,237,500.00	Caltrans Grade Separation / RDA	\$ 1,412,	1,412,500.00
29								\$ 29,224,088.00	088.00
30	Adminstration of	Adminstration of Traffic Fees and CIP @ 15%						\$ 4,383,	4,383,613.20
	MACCOLOGICAL STREET, S		Total \$		100,721,754.00	\$ 71,497,666.00		\$ 33,6(33,607,701

EXHIBIT B

Table 4								timen yar
Updated I	Jrafi 2025 Interse	Updated Draft 2025 Intersection Improvement Needs	nt Needs					
City of Ro	City of Rocklin CIP Update	pdate (July 2011)						T-103 00 115
Danies	Inter	Intersection				Funding Sources	Sac	
Number	~	EastWest	Description of Improvements	Cost	Other Sources	Ources	City	City Traffic Impact
	- 1	Roadway		16000	Amount	Source		Pees
	Sunset Boulevard	West Oaks Boulevard	Change southound inside thru to thru/left (split phase)	\$ 13,200.00	, se		69	13,200.00
2	Park Drive	Stanford Ranch Road	Add 2nd easthound left Add 3rd easthound thru/night	\$ 25,300.00	4		643	25,300.00
٣	Stanford Ranch Road	Sunset Boulevard	Stanford Ranch Sunset Boulevard Add 2nd northbound left Road	\$ 60,000.00	59		69	60,000,00
			widening #12) Add 2nd westbound left					
	PRI 8100 P		Add 3rd easthound thru (part of roadway widening #12) Add 2nd southbound left					
4	Stanford Ranch Road	NB SR 65 Ramps	Add free southbound right Add 2nd northbound left	, 60		Hwy 65 JPA	030	
ĸ	Pacific Street	Simset Boulevard	Sunset Boulevard Add 3rd northbound left Add 3rd southbound thru (part of roadway widening #11) Add free westbound right	\$ 163,300,00			6-9	163,300.00
و	Sierra College Boulevard	Valleyview Parkway	Construct Intersection (part of roadway construction #17 and roadway widening #21)	· 69	1 59		0\$	
7	Midas Av.	Fifth St.& Argonaut Av.	Traffic signals	\$ 375,000.00			\$375,000	00
ø.	8 to 10 undefined locations	d locations	Traffic signals	\$ 1,500,000.00	· ·		8	1,500,000.00
6	6 to 8 sets of intersections		Signal interconnect systems	\$ 400,000.00	69		645	400,000.00
10							643	2,536,800.00
11	Adminstration of	Adminstration of Traffic Fees and CIP	ж @ 15%				69	380,520.00
			TOTAL =	\$ 2,536,800.00	· 89		69	2,917,320.00

*	

EXHIBIT C

Table 5							
Updated	d Draft 2025 latere	Updated Draft 2025 Laterchange Improvement Needs	sp				
Cly of 1	City of Rocklin CIP Update	9					
	Ä	interchange				Funding Sources	
Project Number	_	Hart West Das dem	Description of Improvements	Estimated Total Co.st	Other Sources	unes	City Traffic Impact Fess
	Rosdway	Case II Cot Bushway			Amount	Source	
	SR 65	Sunset Baulevard	Construct interchenge	\$ 16,500,000.00		16,500,000.00 Highway 65 JPA	0
7	SR 65	Whiney Boulevard	Construct interchange	\$ 13,000,000,00	S 11,880,000.00 Developer	Developer	\$1,200,000
m	Stern College Boulevard	At 1-80	Recotistución insechange	\$ 27,798,000.00 \$	\$ 19,185,000.00	Caltrans/ STIP	\$ 8,613,000,00
4	Rocklin Road	Rocklin Rosd 1-80 / Rocklin Rosd interchange		30,000,000 06 \$10,000,000	\$10,000,000	SPRTA/SB 125 spki	\$ 20,090,000.00
~							\$ 29,813,000.00
9	Adminstration of	Adminstration of Treffic Fees and CIP @ 15%	**				\$ 4,471,950,00
			TOTAL- S	\$ 67,298,608.00 \$	\$ 57,485,040.00		5 34,214,950.00

•
2
4
2
3
5
ŭ
F
Ø
Q
•

					Funding Sources		
		Estimate	Estimated Total Cost	Other Sources	Journes	City Traffic	
				Ameunt	Source	Impact Fees	Admis, Fees
Streets	Table 1:	to a	100,721,754 \$	\$ 71,497,666	See Tables	\$ 29,224,088	\$ 4,383,613
Intersections:	Table 2:	*1	2,536,800 3		See Tables	\$ 2,536,800	
Interchanges:	Table 3:	\$	87,298,000	\$ 57,485,000	See Tables	\$ 29,813,000 \$	4
	Total **	~	190,556,554	113		\$ 61,573,888	S
					THE SECOND OF THE PARTY OF TATOR	CHEST WATER	120 E00 02 6

NOTE: [This! Enfanced Cost - Freding from all sources] -- Traffic Impact Fice plus 15% Admin Cost NOTE: COST REVISED - 3PS

Key: Yellow = Project has been completed

INDEX BY CATEGORY

Name	Project #	Page #
Facility Improvement Projects		
City Hall Office Space Study and Remodel	45421	20
Fire Station 24 Security	45451	22
Fire Station 25 Privacy	41016	24
Fire Station 25 Security	41017	26
Police Department HVAC and Roof Replacement	45461	28
Reserve Apparatus Storage	45455	30
Roadway Improvement Projects		
ADA Transition Program HUD Specific Areas	69628	38
ADA Transition Program Non-HUD Areas	45295	40
Aguilar Road Improvements	50104	42
Annual Road Maintenance Program	50007	44
Blue Oaks Pedestrian Crossing	50177	46
Citywide Roadway Resurfacing	50004	48
Five Star Blvd. and Destiny Drive Reconstruction	50049	50
Granite Drive Median	50012	52
I-80 Westbound Auxiliary Lane	50161	54
Mission Hills Phase IV	50154	56
Monument Springs Bridge	50173	58
Pavement Rehabilitation	50005	60
Placer County Water Agency Roadway Improvements	50174	62
Rocklin Road / Sierra College Corridor Multimodal Enhancements	50162	64
Sierra College Blvd. Roadway Rehabilitation	50091	66
Sierra College Blvd. Widening (Schriber Way to Dominguez Road)	50164	68
Stormwater Pipe Improvement Projects		
Stormwater Pipe Replacement Program	50139	74
Parks and Trails Improvement Projects		
Bike Pump Track	45225	80
Park Play Structure Replacements	10605	82
Sunset Whitney Recreation Area Improvements	Multi	84
Sunset Whitney Recreation Area Restrooms	21010	86
Future Improvement Projects		
City Hall HVAC Refurbishment	TBD	90
Community Center Renovation	TBD	92
Farron Street Railroad Crossing Pedestrian Improvement	TBD	94
Johnson Springview Community Park Parking Lot	TBD	96
Kathy Lund Community Park Parking Lot	TBD	98
Kathy Lund Community Park Picnic Pavilion	TBD	100
Pacific Street Curb, Gutter, and Sidewalk	TBD	102
Park Drive Resurface and Restripe	TBD	104
Public Safety Training Center	TBD	104
Quarry District Alley Work	TBD	108
Railroad Avenue North West Extension	TBD	110
Sunset Blvd. Sidewalk		
	TBD	112
Sunset Park Trail Phase A	TBD	114
Whitney Ranch Pkwy and University Avenue Roundabout	TBD	116
Equipment Fire Station Alastina	A1 / A	424
Fire Station Alerting	N/A	121

INDEX BY PROJECT NAME

ADA Transition Program Non-HUD Areas 45299 Roadway Improvement 42 ADA Transition Program Non-HUD Areas 45299 Roadway Improvement 42 Annual Road Maintenance Program 50007 Roadway Improvement 42 Annual Road Maintenance Program 50007 Roadway Improvement 42 Annual Road Maintenance Program 50007 Roadway Improvement 44 Bike Pump Track 45225 Parks and Trails Improvement 46 City Hall HVAC Refurbishment 7B0 Future Improvement 90 City Hall HVAC Refurbishment 7B0 Future Improvement 90 City Hall HVAC Refurbishment 7B0 Future Improvement 90 Citywide Roadway Resurfacing 50004 Roadway Improvement 90 Farron Street Railroad Crossing Pedestrian Improvement 7B0 Future Improvement 92 Farron Street Railroad Crossing Pedestrian Improvement 7B0 Future Improvement 92 Fire Station 24 Security 45451 Facility Improvement 92 Fire Station 25 Privacy 41016 Facility Improvement 92 Fire Station 25 Privacy 41016 Facility Improvement 94 Fire Station 25 Privacy 41017 Facility Improvement 94 Fire Station Alerting N/A Facility Improvement 95 Fire Station Station N/A Facility Improvement 95 Future Improvement 96 Facility Improvement 97 Future Improvement 97 Future Improvement 97 Future Improvement 97 Future Improve	Name	Project #	Category	Page #
Aguilar Road Improvements 50104 Roadway Improvement 44 Annual Road Maintenance Program 50007 Roadway Improvement 44 Bike Pump Track 45225 Parks and Trails Improvement 46 Bike Pump Track 4525 Parks and Trails Improvement 46 Bike Daks Pedestrian Crossing 50177 Roadway Improvement 46 City Hall HVAC Refurbishment TBD Future Improvement 90 City Hall Office Space Study and Remodel 4541 Facility Improvement 20 City Hall Office Space Study and Remodel 4541 Facility Improvement 48 Community Center Renovation TBD Future Improvement 92 Farron Street Railroad Crossing Pedestrian Improvement TBD Future Improvement 94 Fire Station 24 Security 45451 Facility Improvement 94 Fire Station 25 Privacy 41016 Facility Improvement 24 Fire Station 25 Security 45451 Facility Improvement 24 Fire Station 25 Security 41017 Facility Improvement 24 Fire Station Alerting NWA Equipment 250 Fire Station Alerting NWA Equipment 260 Fire Station Alerting NWA Equipment 27 Five Star Blud, and Destiny Drive Reconstruction 50049 Roadway Improvement 50 Granite Drive Median 50012 Roadway Improvement 50 Granite Drive Median 50012 Roadway Improvement 54 Labohson Springview Community Park Parking Lot TBD Future Improvement 98 Kathy Lund Community Park Picnic Pavillon TBD Future Improvement 98 Kathy Lund Community Park Picnic Pavillon TBD Future Improvement 100 Mission Hills Phase IV 50154 Roadway Improvement 58 Ramp Lund Community Park Picnic Pavillon TBD Future Improvement 100 Mission Hills Phase IV 50154 Roadway Improvement 60 Park Park Parkture Replacements 106 Park Park Parkture Replacements 106 Park Park Parkture Replacements 107 Park Park Parkture Replacements 108 Park Park Parkture Replacements 108 Park Park Parkture Replacements 108 Park Park Parkture Replacement 108 Railroad Avenue North West Extension TBD Future Improvement 108 Railroad Avenue North West Extension TBD Future Improvement 108 Railroad Avenue North West Extension TBD Future Improvement 108 Railroad Avenue North West Extension TBD Future Improvement 108 Railroad Avenue North West Ex	ADA Transition Program HUD Specific Areas	69628	Roadway Improvement	38
Annual Road Maintenance Program 50007 Roadway Improvement 80 Bike Pump Track 45225 Parks and Trails Improvement 80 Blue Oaks Pedestrian Crossing 50177 Roadway Improvement 46 City Hall HVAC Refurbishment TBD Future Improvement 90 City Hall HVAC Refurbishment TBD Future Improvement 20 Citywide Roadway Resurfacing 50004 Roadway Improvement 48 Community Center Renovation TBD Future Improvement 92 Farron Street Railroad Crossing Pedestrian Improvement TBD Future Improvement 92 Farron Street Railroad Crossing Pedestrian Improvement TBD Future Improvement 22 Farron Street Railroad Crossing Pedestrian Improvement TBD Future Improvement 22 Farron Street Railroad Crossing Pedestrian Improvement TBD Future Improvement 22 Farron Street Railroad Crossing Pedestrian Improvement TBD Future Improvement 22 Farron Street Railroad Crossing Pedestrian Improvement TBD Future Improvement 22 Farron Street Railroad Crossing Pedestrian Improvement TBD Future Improvement 22 Farron Street Railroad Crossing Pedestrian Improvement TBD Future Improvement 24 Fire Station Alerting N/A Equipment 121 Fire Station Alerting N/A Equipment 122 Fire Station Alerting N/A Equipment 123 Fire Station Alerting N/A Equipment 123 Fire Station Alerting N/A Equipment 124 Fi	ADA Transition Program Non-HUD Areas	45295	Roadway Improvement	40
Bike Pump Track Bike Pump Track Bike Pump Track Bike Oaks Pedestrian Crossing 50177 Roadway Improvement 46 City Hall HVAC Refurbishment TBD Future Improvement 90 City Hall Office Space Study and Remodel 45421 Facility Improvement 20 Citywide Roadway Resurfacing 50004 Roadway Improvement 92 Citywide Roadway Resurfacing 50004 Roadway Improvement 92 Community Center Renovation TBD Future Improvement 92 Farron Street Railroad Crossing Pedestrian Improvement 1BD Future Improvement 92 Fire Station 24 Security 45451 Facility Improvement 24 Fire Station 25 Privacy 4501 Facility Improvement 24 Fire Station 25 Security 41016 Facility Improvement 26 Fire Station 25 Security 41017 Facility Improvement 26 Fire Station Alerting N/A Equipment 26 Fire Station Alerting N/A Equipment 27 Five Star Blvd. and Destiny Drive Reconstruction 50049 Roadway Improvement 50 Granite Drive Median 50012 Roadway Improvement 54 Johnson Springwiew Community Park Parking Lot TBD Future Improvement 98 Kathy Lund Community Park Parking Lot TBD Future Improvement 98 Kathy Lund Community Park Picnic Pavilion TBD Future Improvement 100 Mission Hills Phase IV 5014 Roadway Improvement 56 Monument Springs Bridge 50173 Roadway Improvement 100 Mission Hills Phase IV 5014 Roadway Improvement 102 Park Drive Resurface and Restripe TBD Future Improvement 102 Park Drive Resurface and Restripe TBD Future Improvement 102 Park Play Structure Replacements 10605 Parks and Trails Improvement 102 Park Play Structure Replacements 10605 Parks and Trails Improvement 108 Pacific Street Curth, Gutter, and Sidewalk Improvements 50174 Roadway Improvement 62 Police Department HVAC and Roof Replacement 178 Future Improvement 104 Park Play Structure Replacements 50174 Roadway Improvement 108 Railroad Avenue North West Extension TBD Future Improvement 108 Railroad Avenue North West Exension 1B0 Future Improvement 108 Reserve Apparatus Storage 1850 Roadway Improvement 108 Reserve Apparatus Storage 1850 Roadway Improvement 109 Rocklin Road / Sierra College Corridor Multimodal Enha	Aguilar Road Improvements	50104	Roadway Improvement	42
Blue Oaks Pedestrian Crossing 50177 Roadway Improvement 90 City Hall HVAC Refurbishment TBD Future Improvement 90 City Hall Office Space Study and Remodel 45421 Facility Improvement 20 Citywide Roadway Resurfacing 50004 Roadway Improvement 48 Community Center Renovation TBD Future Improvement 92 Farron Street Railroad Crossing Pedestrian Improvement TBD Future Improvement 92 Fire Station 24 Security 45451 Facility Improvement 22 Fire Station 25 Security 41016 Facility Improvement 26 Fire Station Alerting N/A Equipment 21 Five Star Blud, and Destiny Drive Reconstruction 50049 Roadway Improvement 50 Five Star Blud, and Destiny Drive Reconstruction 50049 Roadway Improvement 52 Five Star Blud, and Destiny Drive Reconstruction 50049 Roadway Improvement 52 Five Star Blud, and Destiny Drive Reconstruction 50049 Roadway Improvement 52 Five Star Blud, and Destiny Drive Reconstruction	Annual Road Maintenance Program	50007	Roadway Improvement	44
City Hall HVAC RefurbishmentTBDFuture Improvement90City Hall Office Space Study and Remodel45421Facility Improvement20Citywide Roadway Resurfacing50004Roadway Improvement48Community Center RenovationTBDFuture Improvement92Farron Street Railroad Crossing Pedestrian ImprovementTBDFuture Improvement29Fire Station 24 Security45451Facility Improvement24Fire Station 25 Privacy41016Facility Improvement26Fire Station AlertingN/AEquipment26Fire Stat Blvd. and Destiny Drive Reconstruction50049Roadway Improvement50Granite Drive Median50012Roadway Improvement52I-80 Westbound Auxiliary Lane50161Roadway Improvement54Johnson Springview Community Park Parking LotTBDFuture Improvement96Kathy Lund Community Park Parking LotTBDFuture Improvement96Kathy Lund Community Park Pricic PavilionTBDFuture Improvement100Mission Hills Phase IV50154Roadway Improvement56Monument Springs Bridge50173Roadway Improvement58Pacific Street Curb, Gutter, and SidewalkTBDFuture Improvement102Park Drive Resurface and RestripeTBDFuture Improvement102Park Play Structure Replacements5005Roadway Improvement60Placer County Water Agency Roadway Improvements50174Roadway Improvement <t< td=""><td>Bike Pump Track</td><td>45225</td><td>Parks and Trails Improvement</td><td>80</td></t<>	Bike Pump Track	45225	Parks and Trails Improvement	80
City Hall Office Space Study and Remodel45421Facility Improvement20Citywide Roadway Resurfacing50004Roadway Improvement48Community Center RenovationTBDFuture Improvement92Farron Street Railroad Crossing Pedestrian Improvement17BDFuture Improvement94Fire Station 24 Security45451Facility Improvement22Fire Station 25 Privacy41016Facility Improvement26Fire Station 25 Privacy41017Facility Improvement26Fire Station AlertingN/AEquipment121Five Star Blvd. and Destiny Drive Reconstruction50049Roadway Improvement50Granite Drive Median50012Roadway Improvement50Granite Drive Median50012Roadway Improvement50Johnson Springview Community Park Parking LotTBDFuture Improvement96Kathy Lund Community Park Parking LotTBDFuture Improvement96Kathy Lund Community Park Picnic PavilionTBDFuture Improvement100Mission Hills Phase IV50154Roadway Improvement56Monument Springs Bridge50173Roadway Improvement102Park Drive Resurface and RestripeTBDFuture Improvement102Park Drive Resurface and RestripeTBDFuture Improvement102Park Play Structure Replacements50165Roadway Improvement60Placer County Water Agency Roadway Improvements50174Roadway Improvement102 <td>Blue Oaks Pedestrian Crossing</td> <td>50177</td> <td>Roadway Improvement</td> <td>46</td>	Blue Oaks Pedestrian Crossing	50177	Roadway Improvement	46
Citywide Roadway Resurfacing50004Roadway Improvement48Community Center RenovationTBDFuture Improvement92Farron Street Railroad Crossing Pedestrian ImprovementTBDFuture Improvement94Fire Station 24 Security45451Facility Improvement22Fire Station 25 Privacy41016Facility Improvement24Fire Station AlertingN/AEquipment121Fire Station AlertingN/AEquipment121Five Star Blvd. and Destiny Drive Reconstruction50049Roadway Improvement50Granite Drive Median50012Roadway Improvement521-80 Westbound Auxiliary Lane50161Roadway Improvement54Johnson Springview Community Park Parking LotTBDFuture Improvement96Kathy Lund Community Park Parking LotTBDFuture Improvement98Kathy Lund Community Park Picnic PavilionTBDFuture Improvement100Mission Hills Phase IV50154Roadway Improvement56Monument Springs Bridge50173Roadway Improvement58Pacific Street Curb, Gutter, and SidewalkTBDFuture Improvement102Park Drive Resurface and RestripeTBDFuture Improvement102Park Paly Structure Replacements5005Roadway Improvement60Placer County Water Agency Roadway Improvements50174Roadway Improvement62Police Department HVAC and Roof Replacement45461Facility Improvement106<	City Hall HVAC Refurbishment	TBD	Future Improvement	90
Community Center Renovation TBD Future Improvement 92 Farron Street Railroad Crossing Pedestrian Improvement TBD Future Improvement 94 Fire Station 24 Security 45451 Facility Improvement 22 Fire Station 25 Privacy 41017 Facility Improvement 24 Fire Station 25 Security 41017 Facility Improvement 26 Fire Station Alerting N/A Equipment 26 Fire Station Alerting N/A Equipment 27 Five Star Bivd. and Destiny Drive Reconstruction 50049 Roadway Improvement 50 Granite Drive Median 50012 Roadway Improvement 54 I-80 Westbound Auxiliary Lane 50161 Roadway Improvement 54 Johnson Springview Community Park Parking Lot TBD Future Improvement 96 Kathy Lund Community Park Parking Lot TBD Future Improvement 98 Kathy Lund Community Park Parking Lot TBD Future Improvement 100 Mission Hills Phase IV Future Improvement 100 Mission Hills Phase IV Future Improvement 100 Mission Hills Phase IV Future Improvement 100 Park Drive Resurface and Restripe TBD Future Improvement 102 Park Drive Resurface and Restripe TBD Future Improvement 102 Park Drive Resurface and Restripe TBD Future Improvement 104 Park Play Structure Replacements 10605 Parks and Trails Improvement 60 Placer County Water Agency Roadway Improvements 50174 Roadway Improvement 60 Placer County Water Agency Roadway Improvements 50174 Roadway Improvement 60 Placer County Water Agency Roadway Improvements 50174 Roadway Improvement 60 Public Safety Training Center 108 Railroad Avenue North West Extension TBD Future Improvement 108 Railroad Avenue North West Extension TBD Future Improvement 108 Railroad Avenue North West Extension TBD Future Improvement 108 Rocklin Road / Sierra College Corridor Multimodal Enhancements 50162 Roadway Improvement 66 Sierra College Blvd. Roadway Rehabilitation 50091 Roadway Improvement 66 Sierra College Blvd. Widening (Schriber Way to Dominguez Road) 50164 Roadway Improvement 68 Stormwater Pipe Replacement Program 50139 Stormwater Pipe Improvement 74 Sunset Blvd. Sidewalk TBD Future Improvement 114 Sunset Blvd. Sidewalk 119 Sunset Park Trail Phase A T	City Hall Office Space Study and Remodel	45421	Facility Improvement	20
Farron Street Railroad Crossing Pedestrian Improvement Fire Station 24 Security Fire Station 24 Security Fire Station 25 Privacy 41016 Facility Improvement 24 Fire Station 25 Privacy 41017 Facility Improvement 26 Fire Station Alerting N/A Equipment 121 Five Star Blvd. and Destiny Drive Reconstruction 50049 Roadway Improvement 50 Granite Drive Median 50012 Roadway Improvement 50 Granite Drive Median 50012 Roadway Improvement 50 Granite Drive Median 50012 Roadway Improvement 50 Granite Drive Median 50016 Roadway Improvement 50 Kathy Lund Community Park Parking Lot Mission Hills Phase IV Folia Roadway Improvement 50 Monument Springs Bridge 50173 Roadway Improvement 50 Monument Springs Bridge 50173 Roadway Improvement 100 Park Play Structure Replacements 100 Park Play Structure Replacements 100 Park Play Structure Replacements 100 Placer County Water Agency Roadway Improvements 50074 Roadway Improvement 60 Placer County Water Agency Roadway Improvements 50075 Roadway Improvement 104 Park Play Structure Replacement 106 Quarry District Alley Work 17BD Future Improvement 107 Reserve Apparatus Storage 45451 Facility Improvement 108 Railroad Avenue North West Extension 17BD Future Improvement 100 Reserve Apparatus Storage 45455 Facility Improvement 100 Reserve Apparatus Storage 45455 Facility Improvement 101 Reserve Apparatus Storage 45455 Facility Improvement 106 Sierra College Blvd. Roadway Rehabilitation 50091 Roadway Improvement 66 Sierra College Blvd. Widening (Schriber Way to Dominguez Road) 50164 Roadway Improvement 67 Sunset Blvd. Sidewalk 78BD Future Improvement 74 Sunset Plice Replacement Program 50139 Future Improvement 74 Sunset Whitney Recreation Area Improvements 75 Multi Par	Citywide Roadway Resurfacing	50004	Roadway Improvement	48
Fire Station 24 Security 45451 Facility Improvement 22 Fire Station 25 Privacy 41016 Facility Improvement 24 Fire Station 25 Privacy 41016 Facility Improvement 26 Fire Station 25 Security 41017 Facility Improvement 26 Fire Station Alerting N/A Equipment 25 Fire Station Alerting N/A Equipment 50 Granite Drive Median 50049 Roadway Improvement 50 Granite Drive Median 50012 Roadway Improvement 51 Five Star Blvd. and Destiny Drive Reconstruction 50049 Roadway Improvement 52 I-80 Westbound Auxiliary Lane 50161 Roadway Improvement 54 Johnson Springview Community Park Parking Lot TBD Future Improvement 96 Kathy Lund Community Park Parking Lot TBD Future Improvement 98 Kathy Lund Community Park Parking Lot TBD Future Improvement 98 Kathy Lund Community Park Parking Lot TBD Future Improvement 100 Mission Hills Phase IV 50154 Roadway Improvement 56 Monument Springs Bridge 50173 Roadway Improvement 58 Pacific Street Curb, Gutter, and Sidewalk TBD Future Improvement 102 Park Play Structure Replacements 10605 Parks and Trails Improvement 104 Park Play Structure Replacements 10605 Parks and Trails Improvement 60 Placer County Water Agency Roadway Improvement 50 Parks and Trails Improvement 60 Placer County Water Agency Roadway Improvement 50 Parks and Trails Improvement 61 Public Safety Training Center TBD Future Improvement 108 Railroad Avenue North West Extension TBD Future Improvement 108 Railroad Avenue North West Extension TBD Future Improvement 108 Rocklin Road / Sierra College Blvd. Roadway Rehabilitation 50091 Roadway Improvement 66 Sierra College Blvd. Roadway Rehabilitation 50091 Roadway Improvement 66 Sierra College Blvd. Roadway Rehabilitation 50091 Roadway Improvement 67 Sierra College Blvd. Roadway Rehabilitation 50091 Roadway Improvement 112 Sunset Blvd. Sidewalk TBD Future Improvement 112 Parks and Trails Improvement 112 Sunset Blvd. Sidewalk 114 Parks and Trails Improvement 114 Sunset Blvd. Sidewalk 114 Parks and Trails Improvement 114 Sunset Whitiney Recreation Area Restrooms 12010 Parks and Trails Improveme	Community Center Renovation	TBD	Future Improvement	92
Fire Station 25 Privacy 41016 Facility Improvement 24 Fire Station 25 Security 41017 Facility Improvement 26 Fire Station Alerting N/A Equipment 121 Five Star Blvd. and Destiny Drive Reconstruction 50049 Roadway Improvement 50 Granite Drive Median 50012 Roadway Improvement 52 I-80 Westbound Auxiliary Lane 50161 Roadway Improvement 54 Johnson Springview Community Park Parking Lot TBD Future Improvement 96 Kathy Lund Community Park Parking Lot TBD Future Improvement 100 Mission Hills Phase IV 50154 Roadway Improvement 100 Mission Hills Phase IV 50154 Roadway Improvement 100 Mission Hills Phase IV 50154 Roadway Improvement 100 Park Drive Resurface and Restripe TBD Future Improvement 102 Park Drive Resurface and Restripe TBD Future Improvement 102 Park Drive Resurface Replacements 10605 Parks and Trails Improvement 82 Pavement Rehabilitation 1060 Parks and Trails Improvement 107 Placer County Water Agency Roadway Improvements 50114 Roadway Improvement 106 Police Department HVAC and Roof Replacement 45461 Facility Improvement 108 Public Safety Training Center 1780 Future Improvement 108 Railroad Avenue North West Extension TBD Future Improvement 108 Railroad Avenue North West Extension TBD Future Improvement 108 Reserve Apparatus Storage 45455 Facility Improvement 110 Servar College Blvd. Widening (Schriber Way to Dominguez Road) 50164 Roadway Improvement 64 Sierra College Blvd. Widening (Schriber Way to Dominguez Road) 50164 Roadway Improvement 64 Sierra College Blvd. Widening (Schriber Way to Dominguez Road) 50164 Roadway Improvement 74 Sunset Brvd. Sidewalk TBD Future Improvement 111 Sunset Park Trail Phase A TBD Future Improvement 111 Sunset Park Trail Phase A TBD Future Improvement 111 Sunset Whitney Recreation Area Restrooms 2010 Parks and Trails Improvement 111 Sunset Whitney Recreation Area Restrooms 2010 Parks and Trails Improvement 111	Farron Street Railroad Crossing Pedestrian Improvement	TBD	Future Improvement	94
Fire Station 25 Security Fire Station Alerting Fire Station Alerti	Fire Station 24 Security	45451	Facility Improvement	22
Fire Station Alerting N/A Equipment 121 Five Star Blvd. and Destiny Drive Reconstruction 50049 Roadway Improvement 50 Granite Drive Median 50012 Roadway Improvement 52 I-80 Westbound Auxiliary Lane 50161 Roadway Improvement 94 Johnson Springview Community Park Parking Lot TBD Future Improvement 98 Kathy Lund Community Park Parking Lot TBD Future Improvement 98 Kathy Lund Community Park Picnic Pavilion TBD Future Improvement 100 Mission Hills Phase IV 50154 Roadway Improvement 56 Monument Springs Bridge 50173 Roadway Improvement 58 Pacific Street Curb, Gutter, and Sidewalk TBD Future Improvement 102 Park Drive Resurface and Restripe TBD Future Improvement 102 Park Park Prive Resurface and Restripe TBD Future Improvement 102 Park Pay Structure Replacements 10605 Parks and Trails Improvement 60 Placer County Water Agency Roadway Improvements 50174 Roadway Improvement 62 Police Department HVAC and Roof Replacement 45461 Facility Improvement 128 Public Safety Training Center TBD Future Improvement 106 Quarry District Alley Work TBD Future Improvement 108 Reserve Apparatus Storage 45455 Facility Improvement 108 Reserve Apparatus Storage 45455 Facility Improvement 30 Rocklin Road / Sierra College Corridor Multimodal Enhancements 50162 Roadway Improvement 66 Sierra College Blvd. Roadway Rehabilitation 50091 Roadway Improvement 68 Sierra College Blvd. Roadway Rehabilitation 50091 Roadway Improvement 68 Sierra College Blvd. Widening (Schriber Way to Dominguez Road) 50164 Roadway Improvement 68 Sierra College Blvd. Widening (Schriber Way to Dominguez Road) 50164 Roadway Improvement 68 Sierra College Blvd. Widening (Schriber Way to Dominguez Road) 50164 Roadway Improvement 68 Sierra College Blvd. Widening (Schriber Way to Dominguez Road) 50164 Roadway Improvement 68 Sierra College Blvd. Widening (Schriber Way to Dominguez Road) 50164 Roadway Improvement 68 Sierra K Trail Phase A Trail	Fire Station 25 Privacy	41016	Facility Improvement	24
Five Star Blvd. and Destiny Drive Reconstruction 50049 Roadway Improvement 52 Granite Drive Median 50012 Roadway Improvement 52 I-80 Westbound Auxiliary Lane 50161 Roadway Improvement 54 Johnson Springview Community Park Parking Lot TBD Future Improvement 96 Kathy Lund Community Park Parking Lot TBD Future Improvement 98 Kathy Lund Community Park Picnic Pavilion TBD Future Improvement 100 Mission Hills Phase IV 50154 Roadway Improvement 56 Monument Springs Bridge 50173 Roadway Improvement 58 Pacific Street Curb, Gutter, and Sidewalk TBD Future Improvement 102 Park Drive Resurface and Restripe TBD Future Improvement 104 Park Play Structure Replacements 10605 Parks and Trails Improvement 82 Pavement Rehabilitation 50005 Roadway Improvement 60 Placer County Water Agency Roadway Improvements 50174 Roadway Improvement 28 Public Safety Training Center TBD Future Improvement 106 Quarry District Alley Work TBD Future Improvement 106 Quarry District Alley Work TBD Future Improvement 106 Railroad Avenue North West Extension TBD Future Improvement 106 Sierra College Blvd. Roadway Rehabilitation 50091 Roadway Improvement 64 Sierra College Blvd. Roadway Rehabilitation 50091 Roadway Improvement 64 Sierra College Blvd. Widening (Schriber Way to Dominguez Road) 50164 Roadway Improvement 64 Sierra College Blvd. Widening (Schriber Way to Dominguez Road) 50164 Roadway Improvement 74 Sunset Blvd. Sidewalk TBD Future Improvement 74 Sunset Whitney Recreation Area Improvements Multi Parks and Trails Improvement 84 Sunset Whitney Recreation Area Improvements Multi Parks and Trails Improvement 84 Sunset Whitney Recreation Area Restrooms 12000 Parks and Trails Improvement 84 Sunset Whitney Recreation Area Restrooms 12000 Parks and Trails Improvement 84 Sunset Whitney Recreation Area Restrooms 12000 Parks and Trails Improvement 84 Sunset Whitney Recreation Area Restrooms 12000 Parks and Trails Im	Fire Station 25 Security	41017	Facility Improvement	26
Granite Drive Median 50012 Roadway Improvement 52 I-80 Westbound Auxiliary Lane 50161 Roadway Improvement 54 Johnson Springview Community Park Parking Lot TBD Future Improvement 98 Kathy Lund Community Park Parking Lot TBD Future Improvement 98 Kathy Lund Community Park Picnic Pavilion TBD Future Improvement 100 Mission Hills Phase IV 50154 Roadway Improvement 56 Monument Springs Bridge 50173 Roadway Improvement 58 Pacific Street Curb, Gutter, and Sidewalk TBD Future Improvement 102 Park Drive Resurface and Restripe TBD Future Improvement 102 Park Play Structure Replacements 10605 Parks and Trails Improvement 82 Pawement Rehabilitation 50005 Roadway Improvement 60 Placer County Water Agency Roadway Improvement 58 Police Department HVAC and Roof Replacement 45461 Facility Improvement 108 Quarry District Alley Work TBD Future Improvement 108 Railroad Avenue North West Extension TBD Future Improvement 108 Railroad Avenue North West Extension TBD Future Improvement 108 Rocklin Road / Sierra College Corridor Multimodal Enhancements 50162 Roadway Improvement 66 Sierra College Blvd. Widening (Schriber Way to Dominguez Road) 50164 Roadway Improvement 66 Sierra College Blvd. Widening (Schriber Way to Dominguez Road) 50164 Roadway Improvement 74 Sunset Blvd. Sidewalk TBD Future Improvement 74 Sunset Blvd. Sidewalk TBD Future Improvement 74 Sunset Blvd. Sidewalk TBD Future Improvement 74 Sunset Whitney Recreation Area Improvements Multi Parks and Trails Improvement 112 Sunset Whitney Recreation Area Improvements Multi Parks and Trails Improvement 84 Sunset Whitney Recreation Area Improvements 84 Sunset Whitney Recreation Area Restrooms 12010 Parks and Trails Improvement 84 Sunset Whitney Recreation Area Restrooms 12010 Parks and Trails Improvement 84	Fire Station Alerting	N/A	Equipment	121
I-80 Westbound Auxiliary Lane Johnson Springview Community Park Parking Lot Kathy Lund Community Park Parking Lot Kathy Lund Community Park Picnic Pavilion Mission Hills Phase IV Monument Springs Bridge Pacific Street Curb, Gutter, and Sidewalk Park Play Structure Replacements Park Play Structure Replacements Pavement Rehabilitation Placer County Water Agency Roadway Improvement Public Safety Training Center TBD Future Improvement 100 Park Drive Resurface and Rostripe Pavement Rehabilitation Pacer County Water Agency Roadway Improvements Police Department HVAC and Roof Replacement Public Safety Training Center TBD Future Improvement 62 Police Department HVAC and Roof Replacement TBD Future Improvement 62 Police Department HVAC and Roof Replacement TBD Future Improvement 106 Quarry District Alley Work TBD Future Improvement 108 Railroad Avenue North West Extension TBD Future Improvement 108 Railroad Avenue North West Extension TBD Future Improvement 100 Reserve Apparatus Storage 45455 Facility Improvement 30 Rocklin Road / Sierra College Corridor Multimodal Enhancements 50162 Roadway Improvement 64 Sierra College Blvd. Roadway Rehabilitation 50091 Roadway Improvement 68 Stormwater Pipe Replacement Program 50139 Stormwater Pipe Improvement 112 Sunset Blvd. Sidewalk TBD Future Improvement 68 Stormwater Pipe Replacement Program 50139 Stormwater Pipe Improvement 112 Sunset Blvd. Sidewalk TBD Future Improvement 112 Sunset Whitney Recreation Area Improvements Multi Parks and Trails Improvement 84 Sunset Whitney Recreation Area Restrooms	Five Star Blvd. and Destiny Drive Reconstruction	50049	Roadway Improvement	50
Johnson Springview Community Park Parking Lot Kathy Lund Community Park Parking Lot Kathy Lund Community Park Parking Lot Rathy Lund Community Park Picnic Pavilion Mission Hills Phase IV Monument Springs Bridge So173 Roadway Improvement So2 Pacific Street Curb, Gutter, and Sidewalk Park Play Structure Replacements Park Play Structure Replacements Pavement Rehabilitation Pavement Rehabilitation Pacer County Water Agency Roadway Improvement So174 Police Department HVAC and Roof Replacement Public Safety Training Center Public Safety Training Center Public Safety Training Center Reserve Apparatus Storage Rocklin Road / Sierra College Corridor Multimodal Enhancements Sierra College Blvd. Widening (Schriber Way to Dominguez Road) Stormwater Pipe Replacement Program Sunset Whitney Recreation Area Restrooms Parks and Trails Improvement Park Play Structure Improvement Public Safety Trails Improvement Park Play Structure Replacement Public Safety Training Center Public Safety Improvement So2 Public Safety Training Center Public Safety Training Cente	Granite Drive Median	50012	Roadway Improvement	52
Kathy Lund Community Park Parking LotTBDFuture Improvement98Kathy Lund Community Park Picnic PavilionTBDFuture Improvement100Mission Hills Phase IV50154Roadway Improvement56Monument Springs Bridge50173Roadway Improvement58Pacific Street Curb, Gutter, and SidewalkTBDFuture Improvement102Park Drive Resurface and RestripeTBDFuture Improvement104Park Play Structure Replacements10605Parks and Trails Improvement82Pavement Rehabilitation50005Roadway Improvement60Placer County Water Agency Roadway Improvements50174Roadway Improvement62Police Department HVAC and Roof Replacement45461Facility Improvement28Public Safety Training CenterTBDFuture Improvement106Quarry District Alley WorkTBDFuture Improvement108Railroad Avenue North West ExtensionTBDFuture Improvement108Reserve Apparatus Storage45455Facility Improvement30Rocklin Road / Sierra College Corridor Multimodal Enhancements50162Roadway Improvement66Sierra College Blvd. Roadway Rehabilitation50091Roadway Improvement66Sierra College Blvd. Widening (Schriber Way to Dominguez Road)50164Roadway Improvement74Sunset Blvd. SidewalkTBDFuture Improvement74Sunset Blvd. SidewalkTBDFuture Improvement112Sunset Whitney Recreati	I-80 Westbound Auxiliary Lane	50161	Roadway Improvement	54
Kathy Lund Community Park Picnic PavilionTBDFuture Improvement100Mission Hills Phase IV50154Roadway Improvement56Monument Springs Bridge50173Roadway Improvement58Pacific Street Curb, Gutter, and SidewalkTBDFuture Improvement102Park Drive Resurface and RestripeTBDFuture Improvement104Park Play Structure Replacements10605Parks and Trails Improvement82Pavement Rehabilitation50005Roadway Improvement60Placer County Water Agency Roadway Improvements50174Roadway Improvement62Police Department HVAC and Roof Replacement45461Facility Improvement106Quarry District Alley WorkTBDFuture Improvement106Railroad Avenue North West ExtensionTBDFuture Improvement110Reserve Apparatus Storage45455Facility Improvement30Rocklin Road / Sierra College Corridor Multimodal Enhancements50162Roadway Improvement66Sierra College Blvd. Roadway Rehabilitation50091Roadway Improvement66Sierra College Blvd. Widening (Schriber Way to Dominguez Road)50164Roadway Improvement74Sunset Blvd. SidewalkTBDFuture Improvement74Sunset Blvd. SidewalkTBDFuture Improvement74Sunset Whitney Recreation Area ImprovementsMultiParks and Trails Improvement84Sunset Whitney Recreation Area EngrovementsMultiParks and Trails Improvement	Johnson Springview Community Park Parking Lot	TBD	Future Improvement	96
Mission Hills Phase IV50154Roadway Improvement56Monument Springs Bridge50173Roadway Improvement58Pacific Street Curb, Gutter, and SidewalkTBDFuture Improvement102Park Drive Resurface and RestripeTBDFuture Improvement104Park Play Structure Replacements10605Parks and Trails Improvement82Pavement Rehabilitation50005Roadway Improvement60Placer County Water Agency Roadway Improvements50174Roadway Improvement62Police Department HVAC and Roof Replacement45461Facility Improvement28Public Safety Training CenterTBDFuture Improvement106Quarry District Alley WorkTBDFuture Improvement108Railroad Avenue North West ExtensionTBDFuture Improvement110Reserve Apparatus Storage45455Facility Improvement30Rocklin Road / Sierra College Corridor Multimodal Enhancements50162Roadway Improvement64Sierra College Blvd. Roadway Rehabilitation50091Roadway Improvement66Sierra College Blvd. Widening (Schriber Way to Dominguez Road)50164Roadway Improvement74Sunset Blvd. SidewalkTBDFuture Improvement112Sunset Blvd. SidewalkTBDFuture Improvement114Sunset Whitney Recreation Area ImprovementsMultiParks and Trails Improvement84Sunset Whitney Recreation Area Restrooms20101Parks and Trails Improvement86 </td <td>Kathy Lund Community Park Parking Lot</td> <td>TBD</td> <td>Future Improvement</td> <td>98</td>	Kathy Lund Community Park Parking Lot	TBD	Future Improvement	98
Monument Springs Bridge50173Roadway Improvement58Pacific Street Curb, Gutter, and SidewalkTBDFuture Improvement102Park Drive Resurface and RestripeTBDFuture Improvement104Park Play Structure Replacements10605Parks and Trails Improvement82Pavement Rehabilitation50005Roadway Improvement60Placer County Water Agency Roadway Improvements50174Roadway Improvement62Police Department HVAC and Roof Replacement45461Facility Improvement28Public Safety Training CenterTBDFuture Improvement106Quarry District Alley WorkTBDFuture Improvement108Railroad Avenue North West ExtensionTBDFuture Improvement110Reserve Apparatus Storage45455Facility Improvement30Rocklin Road / Sierra College Corridor Multimodal Enhancements50162Roadway Improvement64Sierra College Blvd. Roadway Rehabilitation50091Roadway Improvement66Sierra College Blvd. Widening (Schriber Way to Dominguez Road)50164Roadway Improvement68Stormwater Pipe Replacement Program50139Stormwater Pipe Improvement74Sunset Blvd. SidewalkTBDFuture Improvement112Sunset Park Trail Phase ATBDFuture Improvement84Sunset Whitney Recreation Area ImprovementsMultiParks and Trails Improvement84Sunset Whitney Recreation Area Restrooms21010Parks and Trails Improvemen	Kathy Lund Community Park Picnic Pavilion	TBD	Future Improvement	100
Pacific Street Curb, Gutter, and Sidewalk Park Drive Resurface and Restripe TBD Future Improvement 104 Park Play Structure Replacements 10605 Parks and Trails Improvement 82 Pavement Rehabilitation 50005 Roadway Improvement 60 Placer County Water Agency Roadway Improvements 50174 Roadway Improvement 62 Police Department HVAC and Roof Replacement 45461 Facility Improvement 28 Public Safety Training Center TBD Future Improvement 106 Quarry District Alley Work TBD Future Improvement 108 Railroad Avenue North West Extension TBD Future Improvement 110 Reserve Apparatus Storage 45455 Facility Improvement 30 Rocklin Road / Sierra College Corridor Multimodal Enhancements 50162 Roadway Improvement 64 Sierra College Blvd. Roadway Rehabilitation 50091 Roadway Improvement 65 Sierra College Blvd. Widening (Schriber Way to Dominguez Road) 50164 Roadway Improvement 68 Stormwater Pipe Replacement Program 50139 Stormwater Pipe Improvement 74 Sunset Blvd. Sidewalk TBD Future Improvement 112 Sunset Park Trail Phase A TBD Future Improvement 84 Sunset Whitney Recreation Area Improvements Multi Parks and Trails Improvement 84 Sunset Whitney Recreation Area Restrooms 21010 Parks and Trails Improvement	Mission Hills Phase IV	50154	Roadway Improvement	56
Park Drive Resurface and RestripeTBDFuture Improvement104Park Play Structure Replacements10605Parks and Trails Improvement82Pavement Rehabilitation50005Roadway Improvement60Placer County Water Agency Roadway Improvements50174Roadway Improvement62Police Department HVAC and Roof Replacement45461Facility Improvement28Public Safety Training CenterTBDFuture Improvement106Quarry District Alley WorkTBDFuture Improvement108Railroad Avenue North West ExtensionTBDFuture Improvement110Reserve Apparatus Storage45455Facility Improvement30Rocklin Road / Sierra College Corridor Multimodal Enhancements50162Roadway Improvement64Sierra College Blvd. Roadway Rehabilitation50091Roadway Improvement66Sierra College Blvd. Widening (Schriber Way to Dominguez Road)50164Roadway Improvement68Stormwater Pipe Replacement Program50139Stormwater Pipe Improvement74Sunset Blvd. SidewalkTBDFuture Improvement112Sunset Park Trail Phase ATBDFuture Improvement114Sunset Whitney Recreation Area ImprovementsMultiParks and Trails Improvement84Sunset Whitney Recreation Area Restrooms21010Parks and Trails Improvement86	Monument Springs Bridge	50173	Roadway Improvement	58
Park Play Structure Replacements10605Parks and Trails Improvement82Pavement Rehabilitation50005Roadway Improvement60Placer County Water Agency Roadway Improvements50174Roadway Improvement62Police Department HVAC and Roof Replacement45461Facility Improvement28Public Safety Training CenterTBDFuture Improvement106Quarry District Alley WorkTBDFuture Improvement108Railroad Avenue North West ExtensionTBDFuture Improvement110Reserve Apparatus Storage45455Facility Improvement30Rocklin Road / Sierra College Corridor Multimodal Enhancements50162Roadway Improvement64Sierra College Blvd. Roadway Rehabilitation50091Roadway Improvement66Sierra College Blvd. Widening (Schriber Way to Dominguez Road)50164Roadway Improvement68Stormwater Pipe Replacement Program50139Stormwater Pipe Improvement74Sunset Blvd. SidewalkTBDFuture Improvement112Sunset Park Trail Phase ATBDFuture Improvement114Sunset Whitney Recreation Area ImprovementsMultiParks and Trails Improvement84Sunset Whitney Recreation Area Restrooms21010Parks and Trails Improvement86	Pacific Street Curb, Gutter, and Sidewalk	TBD	Future Improvement	102
Pavement Rehabilitation50005Roadway Improvement60Placer County Water Agency Roadway Improvements50174Roadway Improvement62Police Department HVAC and Roof Replacement45461Facility Improvement28Public Safety Training CenterTBDFuture Improvement106Quarry District Alley WorkTBDFuture Improvement108Railroad Avenue North West ExtensionTBDFuture Improvement110Reserve Apparatus Storage45455Facility Improvement30Rocklin Road / Sierra College Corridor Multimodal Enhancements50162Roadway Improvement64Sierra College Blvd. Roadway Rehabilitation50091Roadway Improvement66Sierra College Blvd. Widening (Schriber Way to Dominguez Road)50164Roadway Improvement68Stormwater Pipe Replacement Program50139Stormwater Pipe Improvement74Sunset Blvd. SidewalkTBDFuture Improvement112Sunset Park Trail Phase ATBDFuture Improvement114Sunset Whitney Recreation Area ImprovementsMultiParks and Trails Improvement84Sunset Whitney Recreation Area Restrooms21010Parks and Trails Improvement86	Park Drive Resurface and Restripe	TBD	Future Improvement	104
Placer County Water Agency Roadway Improvements 50174 Roadway Improvement 62 Police Department HVAC and Roof Replacement 45461 Facility Improvement 28 Public Safety Training Center TBD Future Improvement 106 Quarry District Alley Work TBD Future Improvement 108 Railroad Avenue North West Extension TBD Future Improvement 110 Reserve Apparatus Storage 45455 Facility Improvement 30 Rocklin Road / Sierra College Corridor Multimodal Enhancements 50162 Roadway Improvement 64 Sierra College Blvd. Roadway Rehabilitation 50091 Roadway Improvement 66 Sierra College Blvd. Widening (Schriber Way to Dominguez Road) 50164 Roadway Improvement 68 Stormwater Pipe Replacement Program 50139 Stormwater Pipe Improvement 74 Sunset Blvd. Sidewalk TBD Future Improvement 112 Sunset Park Trail Phase A TBD Future Improvement 114 Sunset Whitney Recreation Area Improvements Multi Parks and Trails Improvement 84 Sunset Whitney Recreation Area Restrooms 21010 Parks and Trails Improvement 86	Park Play Structure Replacements	10605	Parks and Trails Improvement	82
Police Department HVAC and Roof Replacement 45461 Facility Improvement 28 Public Safety Training Center TBD Future Improvement 106 Quarry District Alley Work TBD Future Improvement 108 Railroad Avenue North West Extension TBD Future Improvement 110 Reserve Apparatus Storage 45455 Facility Improvement 30 Rocklin Road / Sierra College Corridor Multimodal Enhancements 50162 Roadway Improvement 64 Sierra College Blvd. Roadway Rehabilitation 50091 Roadway Improvement 66 Sierra College Blvd. Widening (Schriber Way to Dominguez Road) 50164 Roadway Improvement 68 Stormwater Pipe Replacement Program 50139 Stormwater Pipe Improvement 74 Sunset Blvd. Sidewalk TBD Future Improvement 112 Sunset Park Trail Phase A TBD Future Improvement 114 Sunset Whitney Recreation Area Improvements Multi Parks and Trails Improvement 84 Sunset Whitney Recreation Area Restrooms 21010 Parks and Trails Improvement 86	Pavement Rehabilitation	50005	Roadway Improvement	60
Public Safety Training Center Quarry District Alley Work Railroad Avenue North West Extension Reserve Apparatus Storage Rocklin Road / Sierra College Corridor Multimodal Enhancements Sierra College Blvd. Roadway Rehabilitation Sierra College Blvd. Widening (Schriber Way to Dominguez Road) Stormwater Pipe Replacement Program Sunset Blvd. Sidewalk Sunset Park Trail Phase A Sunset Whitney Recreation Area Improvements TBD Future Improvement 106 Future Improvement 108 Future Improvement 50162 Foodway Improvement 64 Roadway Improvement 68 Stormwater Pipe Improvement 74 Sunset Blvd. Sidewalk TBD Future Improvement 112 Sunset Whitney Recreation Area Improvements Multi Parks and Trails Improvement 84 Sunset Whitney Recreation Area Restrooms	Placer County Water Agency Roadway Improvements	50174	Roadway Improvement	62
Quarry District Alley WorkTBDFuture Improvement108Railroad Avenue North West ExtensionTBDFuture Improvement110Reserve Apparatus Storage45455Facility Improvement30Rocklin Road / Sierra College Corridor Multimodal Enhancements50162Roadway Improvement64Sierra College Blvd. Roadway Rehabilitation50091Roadway Improvement66Sierra College Blvd. Widening (Schriber Way to Dominguez Road)50164Roadway Improvement68Stormwater Pipe Replacement Program50139Stormwater Pipe Improvement74Sunset Blvd. SidewalkTBDFuture Improvement112Sunset Park Trail Phase ATBDFuture Improvement114Sunset Whitney Recreation Area ImprovementsMultiParks and Trails Improvement84Sunset Whitney Recreation Area Restrooms21010Parks and Trails Improvement86	Police Department HVAC and Roof Replacement	45461	Facility Improvement	28
Railroad Avenue North West Extension Reserve Apparatus Storage 45455 Facility Improvement 30 Rocklin Road / Sierra College Corridor Multimodal Enhancements 50162 Roadway Improvement 64 Sierra College Blvd. Roadway Rehabilitation 50091 Roadway Improvement 66 Sierra College Blvd. Widening (Schriber Way to Dominguez Road) 50164 Roadway Improvement 68 Stormwater Pipe Replacement Program 50139 Stormwater Pipe Improvement 74 Sunset Blvd. Sidewalk TBD Future Improvement 112 Sunset Park Trail Phase A TBD Future Improvement 114 Sunset Whitney Recreation Area Improvements Multi Parks and Trails Improvement 84 Sunset Whitney Recreation Area Restrooms 21010 Parks and Trails Improvement	Public Safety Training Center	TBD	Future Improvement	106
Reserve Apparatus Storage45455Facility Improvement30Rocklin Road / Sierra College Corridor Multimodal Enhancements50162Roadway Improvement64Sierra College Blvd. Roadway Rehabilitation50091Roadway Improvement66Sierra College Blvd. Widening (Schriber Way to Dominguez Road)50164Roadway Improvement68Stormwater Pipe Replacement Program50139Stormwater Pipe Improvement74Sunset Blvd. SidewalkTBDFuture Improvement112Sunset Park Trail Phase ATBDFuture Improvement114Sunset Whitney Recreation Area ImprovementsMultiParks and Trails Improvement84Sunset Whitney Recreation Area Restrooms21010Parks and Trails Improvement86	Quarry District Alley Work	TBD	Future Improvement	108
Rocklin Road / Sierra College Corridor Multimodal Enhancements 50162 Roadway Improvement 64 Sierra College Blvd. Roadway Rehabilitation 50091 Roadway Improvement 68 Sierra College Blvd. Widening (Schriber Way to Dominguez Road) 50164 Roadway Improvement 68 Stormwater Pipe Replacement Program 50139 Stormwater Pipe Improvement 74 Sunset Blvd. Sidewalk TBD Future Improvement 112 Sunset Park Trail Phase A TBD Future Improvement 114 Sunset Whitney Recreation Area Improvements Multi Parks and Trails Improvement 84 Sunset Whitney Recreation Area Restrooms 21010 Parks and Trails Improvement	Railroad Avenue North West Extension	TBD	Future Improvement	110
Sierra College Blvd. Roadway Rehabilitation50091Roadway Improvement66Sierra College Blvd. Widening (Schriber Way to Dominguez Road)50164Roadway Improvement68Stormwater Pipe Replacement Program50139Stormwater Pipe Improvement74Sunset Blvd. SidewalkTBDFuture Improvement112Sunset Park Trail Phase ATBDFuture Improvement114Sunset Whitney Recreation Area ImprovementsMultiParks and Trails Improvement84Sunset Whitney Recreation Area Restrooms21010Parks and Trails Improvement86	Reserve Apparatus Storage	45455	Facility Improvement	30
Sierra College Blvd. Widening (Schriber Way to Dominguez Road)50164Roadway Improvement68Stormwater Pipe Replacement Program50139Stormwater Pipe Improvement74Sunset Blvd. SidewalkTBDFuture Improvement112Sunset Park Trail Phase ATBDFuture Improvement114Sunset Whitney Recreation Area ImprovementsMultiParks and Trails Improvement84Sunset Whitney Recreation Area Restrooms21010Parks and Trails Improvement86	Rocklin Road / Sierra College Corridor Multimodal Enhancements	50162	Roadway Improvement	64
Stormwater Pipe Replacement Program50139Stormwater Pipe Improvement74Sunset Blvd. SidewalkTBDFuture Improvement112Sunset Park Trail Phase ATBDFuture Improvement114Sunset Whitney Recreation Area ImprovementsMultiParks and Trails Improvement84Sunset Whitney Recreation Area Restrooms21010Parks and Trails Improvement86	Sierra College Blvd. Roadway Rehabilitation	50091	Roadway Improvement	66
Sunset Blvd. SidewalkTBDFuture Improvement112Sunset Park Trail Phase ATBDFuture Improvement114Sunset Whitney Recreation Area ImprovementsMultiParks and Trails Improvement84Sunset Whitney Recreation Area Restrooms21010Parks and Trails Improvement86	Sierra College Blvd. Widening (Schriber Way to Dominguez Road)	50164	Roadway Improvement	68
Sunset Park Trail Phase A TBD Future Improvement 114 Sunset Whitney Recreation Area Improvements Multi Parks and Trails Improvement 84 Sunset Whitney Recreation Area Restrooms 21010 Parks and Trails Improvement 86		50139	Stormwater Pipe Improvement	74
Sunset Whitney Recreation Area Improvements Multi Parks and Trails Improvement 84 Sunset Whitney Recreation Area Restrooms 21010 Parks and Trails Improvement 86	Sunset Blvd. Sidewalk	TBD	Future Improvement	112
Sunset Whitney Recreation Area Restrooms 21010 Parks and Trails Improvement 86	Sunset Park Trail Phase A	TBD	Future Improvement	114
	Sunset Whitney Recreation Area Improvements	Multi	Parks and Trails Improvement	84
	Sunset Whitney Recreation Area Restrooms	21010	Parks and Trails Improvement	86
		TBD		116

This page is intentionally left blank.

